



2019 Public Transportation Projects

- Bus Lanes and Early Morning Bus Service
- Neighborhood Mobility mirco HUBs
- Rail Vision



Key Aspirational Targets

Access

Reliability

Safety

Every home in Boston within a 10 min walk of rail station or Rapid Bus Route, Hubway Station, *and* Carshare

Bostonians' average commute to work time will decrease by 10% Eliminate traffic fatalities in Boston

From **42%** of households to **100%**

From **28.8** minutes to **25.9**

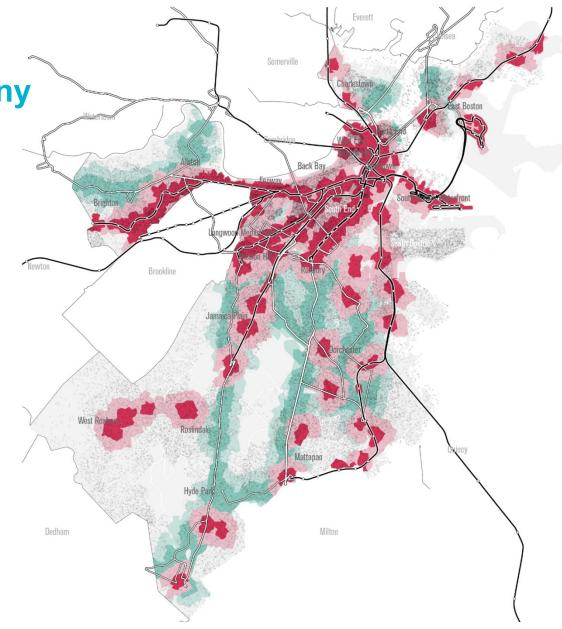
From an average of 18 per year to zero traffic deaths



Opportunity and Access New jobsbut limited access for many

Jobs Today Downtown and Back Bay Longwood Medical Area and Kendall Square South Boston Waterfront Kendall Square

Future Growth Suffolk Downs – East Boston Widett Circle Allston Yards Readville





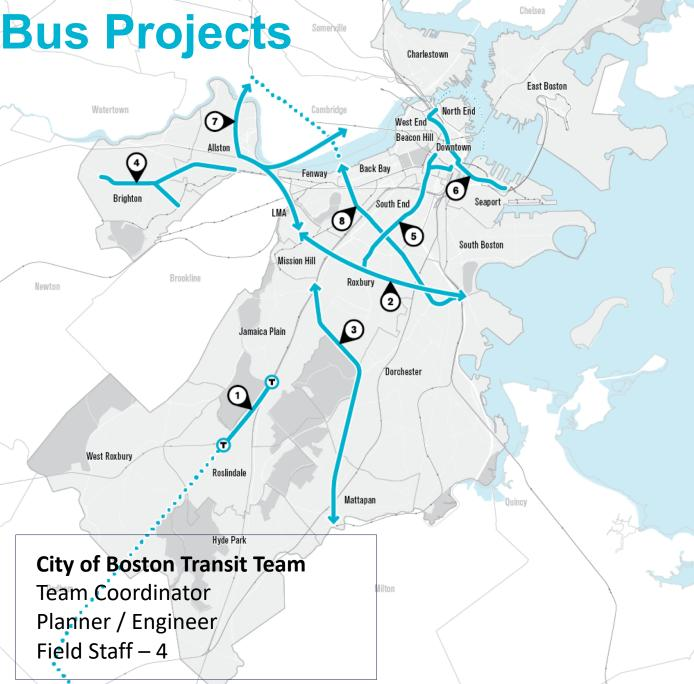
Go Boston 2030 Rapid Bus Projects

Shared Projects + Partnerships

Ongoing: Forest Hills to Roslindale Square North Washington Street Brighton Avenue Washington Street Silver line


Early Morning Bus Service AFC 2.0

Next Generation: Mattapan to LMA Oak Square to Commonwealth Ave. North Station to South Boston Massachusetts Avenue



Everett

Roslindale: Pilot to Permanent Bus Lane Travel times reduced by 20-25% during worst AM congestion





Bus Lanes City-MBTA Partnerships

Determining Shared Responsibility

2019 Projects

- North Washington Street
- Brighton Avenue
- Washington Street (Silver Line)

Responsibilities

- Community Process
- Design
- Installation
- Maintenance: Paint, Signs, Enforcement
- Transit Signal Priority
- Performance Measures



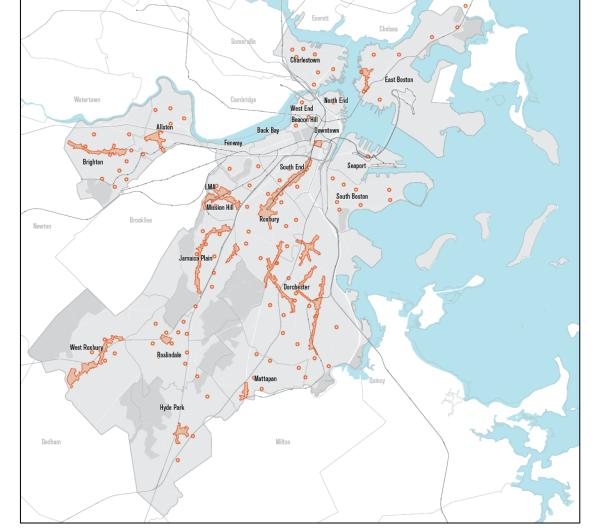
Neighborhood Mobility microHUBs Expanding travel choices













Go Boston 2030 Urban Rail Coordinating with Rail Vision

Fairmount Line Service Improvements South Station Expansion West Station Transit Hub

Orange and Red Line Service Improvements Red – Blue Connector Green Line Transit Signal Priority

