STORMWATER POLLUTION PREVENTION (SWPP) PLAN

Prepared for

MBTA CABOT YARD 275 DORCHESTER AVENUE SOUTH BOSTON, MASSACHUSETTS 02127-1809

May 30, 2021

Prepared by



ATLAS – ATC GROUP SERVICES LLC 10 State Street Suite 100 Woburn, Massachusetts 01801

| Tel: | (781) 932-9400 |
|------|----------------|
| Fax: | (781) 932-6211 |

STORMWATER POLLUTION PREVENTION (SWPP) PLAN

Prepared for

MBTA CABOT YARD 275 DORCHESTER AVENUE SOUTH BOSTON, MASSACHUSETTS 02127-1809

SWPP PLAN CONTACT:

Cosette DeCoste MBTA Environmental 10 Park Plaza; Room 6720 Boston, Massachusetts 02116 617-780-4056

SWPP PLAN PREPARATION DATE:

May 30, 2021

TABLE OF CONTENTS

| EXECUT | FIVE SUMMARY | iii |
|--------|--|------|
| 1. FAC | ILITY DESCRIPTION AND CONTACT INFORMATION | 1 |
| 1.1 | Facility Information | 1 |
| 1.2 | Facility Discharge Information | 2 |
| 1.3 | Contact Information/Responsible Parties | 3 |
| 1.4 | Stormwater Pollution Prevention Team | 3 |
| 1.5 | Site / Facility Description | 4 |
| 1.6 | Site Drainage | 5 |
| 1.7 | General Site Location Map | 5 |
| 1.8 | Site Map | 5 |
| 2. POT | ENTIAL POLLUTANT SOURCES | 6 |
| 2.1 | Potential Pollutants Associated with Industrial Activity or Spills / Leaks | 6 |
| 2.2 | Unauthorized Non-Stormwater Discharges Documentation | 9 |
| 2.3 | Salt | . 10 |
| 2.4 | Sampling Data Summary | . 10 |
| 3. STO | RMWATER CONTROL MEASURES | .11 |
| 3.1 | Signage to Identify Permit Coverage | .11 |
| 3.2 | Non-Numeric Technology-Based Effluent Limits | .11 |
| 3.3 | Minimize Exposure | .12 |
| 3.4 | Good Housekeeping | .12 |
| 3.5 | Maintenance | .12 |
| 3.6 | Spill Prevention Measures | . 12 |
| 3.7 | Spill Response Procedures | .13 |
| 3.8 | Erosion and Sediment Control | .14 |
| 3.9 | Management Runoff | . 15 |
| 3.10 | Dust Generation and Vehicle Tracking of Industrial Materials | . 15 |
| 3.11 | Employee Training | . 15 |
| 3.12 | Sector-Specific Non-Numeric Effluent Limits | . 15 |
| 3.13 | Numeric Effluent Limitations Based on Effluent Limitations Guidelines | . 15 |
| 3.14 | Water Quality-Based Effluent Limitations | . 15 |
| 3.15 | Indicator Monitoring | .16 |



| 3.16 | Water Quality Standards | 16 |
|---------------------------|---|-----------------------|
| 4. SCH | EDULES AND PROCEDURES FOR MONITORING | 18 |
| 4.1 | Monthly Facility Compliance Inspections | 18 |
| 4.2 | Quarterly Visual Assessment of Stormwater Discharges | 18 |
| 4.3 | Monitoring | 19 |
| 4.4 | Recordkeeping | 20 |
| | | |
| | CUMENTATION TO SUPPORT ELIGIBILITY CONSIDERATIONS UNDER OTHI | |
| | | 21 |
| LAWS | | 21 21 |
| LAWS 5.1 5.2 | Documentation Regarding Endangered Species | 21 21 21 |
| 5.1 5.2 6. COR | Documentation Regarding Endangered Species Documentation Regarding Historic Properties | 21 21 21 21 |

- FIGURES: 1. Site Aerial Map
 - 2. Site Location Map
 - 3. Site Plan

ATTACHMENTS: A. Spill Reporting

- A.1: List of Significant Spills or Leaks
- A.2: Information Provided to the National Response Center in the Event of a Discharge

B. Stormwater Checklists and Other Documentation

- B.1: SWPP Plan Revision Log
- B.2: Employee Training Log
- B.3: Quarterly Stormwater Discharge Visual Assessment Form
- B.4: Non-Stormwater Discharge Monitoring / Assessment Form

C. Endangered Species Information (Criterion A)

D. Stormwater Notice of Intent and MSGP Permit

- D.1: Notice of Intent
- D.2: MSGP Permit



2

EXECUTIVE SUMMARY

This Stormwater Pollution Prevention Plan (SWPP) Plan for the Massachusetts Bay Transportation Authority (MBTA) Cabot Yard in Boston, Massachusetts (referred to in this Plan as "the Facility") meets the requirements of the United States Environmental Protection Agency (USEPA) Multi-Sector General Permit for Commonwealth of Massachusetts MAR050000. The Plan provides information on potential pollutant sources and Best Management Practices (BMPs) to minimize the potential for adverse impact to stormwater. This SWPP Plan is required for compliance with Federal and state laws and regulations.

The Clean Water Act (CWA) and associated U.S. Environmental Protection Agency (USEPA) and state regulations require permits for facilities that conduct specified regulated activities that may contaminate stormwater discharges. In the state of Massachusetts, primary responsibility for administering the stormwater pollution prevention program rests with the USEPA.

Federal regulation 40 CFR 122.26(b)(14) specifies which industrial facilities are potentially subject to Phase I of the National Pollutant Discharge Elimination System (NPDES) Stormwater Program. The definition uses either Standard Industrial Classification (SIC) code or narrative descriptions to characterize the activities into 11 categories. MBTA facilities with a SIC code of 4111, "Local and Suburban Transit," are regulated under category "(viii) Transportation." Under this category, only the portions of the facility that are either involved in vehicle maintenance (including vehicle and equipment fluid changes, mechanical repairs, parts cleaning, refinishing, painting and/or fueling, locomotive sanding, storage of vehicles and equipment waiting for repair or maintenance) and the storage of the related materials and waste materials (including fuel, batteries, tires, or oil) and equipment cleaning operations are considered and need permit coverage. Therefore, the Facility must obtain an industrial stormwater discharge permit; operate under a state-sponsored Industrial Stormwater Discharge General Permit, or complete and submit, if applicable, a stormwater No Exposure Certification (NEC).

The USEPA signed and issued the 2021 Multi-Sector General Permit (MSGP) for industrial stormwater discharges on January 15, 2021. The 2021 MSGP became effective on March 1, 2021 and replaced the 2015 MSGP. The USEPA issued a general National Pollutant Discharge Elimination System (NPDES) stormwater permit for industrial activities for Commonwealth of Massachusetts (NPDES Permit Number MAR05J02E). To apply for coverage under this general NPDES permit, the MBTA submitted a Notice of Intent (NOI) for the Facility to the USEPA. EPA requires an electronic submittal of the NOI using the USEPA's NPDES eReporting Tool, NeT-MSGP, which is accessible through USEPA's Central Data Exchange (CDX) at https://cdxnodengn.epa.gov/net-msgp/action/login.

Prior to the expiration of the current general permit, the MBTA submitted an NOI for the Facility to the USEPA in NeT and prepared this SWPP Plan to satisfy USEPA's General Permit Number MAR050000. Copies of the current NOI form and general stormwater permit are included in Appendix A. Note that changes to information in the NOI (i.e., for all parameters, when benchmark monitoring or impaired waters monitoring is no longer required; or when 30-day follow-up monitoring is required because of a numeric effluent limit exceedance) must be addressed by submittal of a "Change NOI" in NeT. A copy of the Change NOI must be maintained in Appendix A.

To maintain compliance with the stormwater discharge regulations of 40 CFR 122.26 under the Clean Water Act, the following activities must be performed at the frequency indicated:

| INITIALLY | • Review Plan and sign the SWPP Plan Certification Statement (See Section 7.1). |
|-----------|--|
| | • Establish an SWPP Plan Implementation Team and assign responsibilities to ensure that the best management practices, inspections, and other requirements of the Plan will be implemented and maintained (See Section 1.4). |
| | Post a sign to identify permit coverage (See Section 3.1) |
| | Conduct SWPP training (See Section 3.11). |



| | Conduct an "Unauthorized Non-Stormwater Discharges" Assessment (See Section 2.2) and |
|-----------|---|
| | document findings on Form B.4 (See Appendix B). |
| MONTHLY | Conduct inspections of discharge points, catch basins and control measures to observe evidence of spills, staining, corrosion, damage to equipment or containers and other conditions that could result in stormwater impact or noncompliance. Inspections are conducted and maintained electronically (See Section 4.1). |
| QUARTERLY | Visually monitor stormwater discharges and record the observations as outlined on Form B.3, Quarterly Stormwater Discharge Quality Visual Assessment (See Appendix B). Collect stormwater samples from the discharge of the Facility outfalls as required by the stormwater permit for Indicator Monitoring. Submit the samples for laboratory analysis and review results against prior results (See Section 3.13). |
| ANNUALLY | Conduct SWPP training and spill response-related training (for employees who may respond to spills and releases) for all personnel who engage in activities that may impact stormwater and document attendance. Document training on Form B.2, Employee Training Log (See Appendix B). |
| | Collect stormwater samples from the discharge of the Facility stormwater outfalls as required by the stormwater permit. Submit the samples for laboratory analysis. Submit the analytical results to the USEPA. |
| | Submit an Annual Report to the USEPA. |
| | Review and update the SWPP Plan. Document and review and evaluation on Form B.1: SWPP Plan Revision Log (See Appendix B). This includes changes to the SWPPP Team, emergency contact lists and phone numbers, and other changes. Maintain these records with the SWPP Plan. |
| AS NEEDED | • Implement and maintain all BMPs established in the SWPP Plan, presented in Section 3. |
| | • Conduct a non-stormwater discharge assessment. Document the findings on Form B.4, Non-Stormwater Discharge Monitoring/Assessment (See Appendix B). |
| | • Complete and maintain the spill discharge reporting log, Form B.2, List of Significant Spills or Leaks B.1, located in Appendix B of the Plan. |
| | • In the event of a spill or release, notify the appropriate state/federal/local agencies – see Section 3.7 and the Internal and External Contact Table. |
| | • Update the SWPPP whenever there is a change in design, construction, operation or maintenance, which has a significant effect on the potential for the discharge of pollutants to waters of the State. Document changes on Form B.1, SWPP Plan Revision Log (See Appendix C). |
| | • Update Form A1, List of Significant Spills or Leaks (See Appendix B) and revise Section 4: Stormwater Control Measures within 14 calendar days of knowledge of a release equal to or in excess of a reportable quantity under 40 CFR 110.6, 117, 302.4, or 355, Appendix A. |
| | • Spill notification/investigation records will be completed and maintained as required (using Form A.1: Spill Discharge Reporting Form (See Appendix A). |
| | Submit changes to information in the Notice of Intent (NOI) using a "Change NOI" in USEPA's electronic National Pollutant Discharge Elimination System (NPDES) eReporting Tool (NeT) at http://water.epa.gov/polwaste/npdes/stormwater/Stormwater-eNOI-System- for-EPAs-Multisector-General-Permit.cfm. |
| | • Submit a new NOI to the USEPA using NeT prior to expiration of the current General Permit (February 28, 2026). Note that some facilities may be required to submit an Endangered Species Act Criterion C Eligibly Form to the Agency at least 30 days prior to submittal of the NOI. |

Records related to the SWPPP must be kept with the SWPPP for a period of at least three years from the date that your coverage under this permit expires or is terminated.



1. FACILITY DESCRIPTION AND CONTACT INFORMATION

1.1 Facility Information

| Name of Facility: | MBTA Cabot Yard |
|--|---|
| Street: | 275 Dorchester Avenue |
| City, State, ZIP: | South Boston, Massachusetts 02127-1809 |
| County or Similar Subdivision: | Suffolk |
| Permit Tracking Number: | NPDES Permit Number MAR053335 |
| Primary SIC (Or 2-letter Activity) Code: | 4111 |
| Applicable sector and subsector: | P1 |
| Latitude/Longitude: | |
| Latitude: | 42.339083 N |
| Longitude: | 71.057288 W |
| | Topographic Map |
| Method for determination: | GPS |
| | ☐ Other (Google Earth Pro and www.gps-coordinates.net) |
| | ⊠ NAD 27 |
| Horizontal Reference Datum: | □ NAD 83 |
| | □ WGS 84 |
| Indian Reservation? | This Facility is not located in Indian Country |
| Federal Operator of the Facility? | The Facility Operator is not a department, agency or instrumentality of the executive, legislative and judicial branches of the Federal government of the United States |
| Estimated area of industrial activity at site exposed to stormwater: | 12.3 acres (estimated) |



1.2 Facility Discharge Information

| Does Facility discharge stormwater into a municipal separate storm sewer system (MS4): | Yes 🗌 No |
|--|--|
| If "Yes," name of MS4 Operator: | Boston Water and Sewer Commission (BWSC) |
| Name(s) of surface water(s) that receive stormwater from Facility: | Inner Boston Harbor / Fort Point Channel (MA70-02) |
| Number of outfalls | Two (Outfalls 001 and 002) |
| Are any receiving waters impaired? | Yes 🗌 No |
| Name of impaired receiving water(s): | Fort Point Channel |
| Identify pollutant(s) causing impairment(s): | Cause Unknown (Contaminants in Fish and/or Shellfish), Dissolved Oxygen, Enterococcus, Fecal Coliform, PCBs In Fish Tissue |
| Has a Total Maximum Daily Load (TMDL) been completed for any of the identified pollutants? | 🗌 Yes 🛛 No |
| If yes, list the TMDL pollutants | NA |
| Pollutants which require annual monitoring | Phosphorus (Total) Nitrogen (Total) Enterococcus Fecal Coliform |
| Which pollutants may be present in Facility stormwater discharges? | Phosphorus |
| Does Facility discharge stormwater into a Tier 2, Tier 2.5 or Tier 3 receiving water? | □ Yes |
| Are any stormwater discharges subject to effluent limitation guidelines (ELGs)? | No |
| If "Yes," which guidelines apply? | NA |



| Facility Operator Name: | МВТА | | | | |
|-------------------------------------|---|--------|----|------|------------|
| Facility Address: | 275 Dorchester Aven | ue | | | |
| City: | Boston | State: | MA | Zip: | 02127-1809 |
| Telephone: | (617) 222-5380 E-Mail: Environmental@mbta.com | | | | ota.com |
| Facility Owner Name: | MBTA | | | | |
| Operator Address: | 10 Park Plaza - Room 6720 | | | | |
| City: | Boston State: MA Zip: 02116 | | | | |
| Telephone: | (617) 222-4376 E-Mail: Environmental@mbta.com | | | | |
| SWPP Plan Contact Name (Primary): | Steve Hicks | | | | |
| Telephone: | (617) 222- 6264 E-Mail: Shicks@mbta.com | | | | |
| SWPP Plan Contact Name (Alternate): | Cosette DeCoste | | | | |
| Telephone: | (617) 780-4056 E-Mail: cdecoste@mbta.com | | | | |

1.3 Contact Information/Responsible Parties

1.4 Stormwater Pollution Prevention Team

The SWPP Team is responsible for overseeing development of and any modifications to the SWPP Plan, implementing and maintaining control measures/BMPs, and taking corrective actions when required. Each SWPP Team member must have ready access to the 2021 MSGP, the most updated copy of the facility SWPP Plan, and other relevant documents. Facility staff members are assigned the following responsibilities:

- The Facility Manager is responsible for overall facility compliance, including document and records management, stormwater inspection, hazardous material storage, mobile fueling operations, and tank maintenance, coordination of plan development and updates, plan implementation, and designation of team members
- The Facility Supervisor assists the Facility Manager with Plan implementation and conducts inspections, oversees preventative maintenance and good housekeeping, updates program, recommends changes in operations, equipment, layout, and use of materials, and prepares reports
- Designated Maintenance Personnel are responsible for practicing preventative maintenance and good housekeeping measures, assigning with BMPs implementation and cleanup procedures, and performing required inspections and repairs

A list of SWPP Team member names is provided in the following table:



| TABLE 1.1: SWPP TEAM MEMBERS | | | | |
|---|--|--|--|--|
| Team Member Names | Responsibilities | | | |
| Steve Hicks | Reporting upset conditions observed on-site | | | |
| Cosette DeCoste Christine Lentini Mark Lombardo | Conducting monthly facility compliance inspections and assisting in coordinating/conducting quarterly and annual facility stormwater inspections | | | |
| Terra Environmental | Conduct quarterly visual stormwater inspections and effluent sampling | | | |

1.5 Site / Facility Description

Cabot Yard is located in a heavy traffic area at 275 Dorchester Avenue in Boston, Massachusetts. Just east of the Southeast Expressway (Route 93), the property consists of a parcel bordered by West 4th Street to the north, Dorchester Avenue to the east, the South Boston Bypass and CSX rail line to the south and the CSX rail yard to the west. The property also includes a parcel that lies north of West 4th Street and is bordered by Broadway Bridge to the north, Foundry Street to the east and the MBTA right-of-way to the west. The property and surrounding area is zoned for mixed (residential, commercial and industrial) use.

The main entrance to the Facility is on Dorchester Avenue, south of the Bus Maintenance Garage. A second gated employee entrance is located on West 4th Street at the intersection with Foundry Street. The majority of the Facility outside the building footprints is paved. Open parking areas for buses and cars are located at both entrances.

On-site structures and features south of West 4th Street include the following:

- Bus Maintenance Garage
- Rapid Transit Line (RTL) Carhouse
- Non-Revenue Automobile Repair Shop
- Office/Training Buildings
- RTL Signal Tower
- Compressed Natural Gas (CNG) building
- CNG Fueling Islands
- Steam Plant (inactive)
- Groundwater Remediation Plant
- Tire Shop
- Signal Repair and Key Shop

On-site structures and features north of West 4th Street include the following:

- Track Worker Lobby
- Traction Power Substation
- Storage trailers for various MBTA departments and trades

There are two main buildings (Bus Maintenance Garage and RTL Repair Carhouse), both of which were constructed in 1973 and operate 24 hours per day, 7 days per week. The Bus maintenance Garage is an approximately 158,000-square foot two-story building that includes ten (10) bus repair bays and lifts, two inspection pits, a touch-up and body work bay, two bus wash bays and diesel fueling alleys, a battery room and an overnight bus storage area. The west side of the building used for bus storage and the east side is used for bus maintenance and repairs. The bus fueling alley and wash bay are located on the east end of the building.



The second floor contains offices and training classrooms. All floor drains in the building discharge to an oil/water separator (OWS) prior to being discharged to the MWRA sewer. An unleaded gasoline dispenser is located outside the northeast corner of the building and provides fuel for non-revenue automobiles.

The RTL Carhouse is a 122,000-square foot maintenance facility for Red Line subway cars. This building includes four (4) inspection and maintenance pit alleys, a railcar washing alley, a railcar paint booth, four railcar lifts, and a wheel turning pit.

A 3,600-square foot Automotive Repair Shop is located northeast of the bus Maintenance Garage. This building is used for repair and maintenance of non-revenue vehicles, half of which are MBTA police cars and motorcycles. The Shop contains three (3) repair bays and an outdoor gasoline-dispensing island for fueling MBTA motorcycles.

Other on-site building include the CNG Dispensing Facility, a former Steam Plant, a two-story Signal Repair and Key Shop for signal maintenance and repair and miscellaneous trailers/storage units, used for training and parts storage. A Groundwater Remediation Plant is located south of the Bus Garage at the corner of Dorchester Avenue and Haul Road. The Facility is covered under an individual discharge NPDES permit.

Note that the Facility is not located within ½ mile of water supply project areas, Areas of Critical Environmental Concerns (ACECs) or Habitats for Species of Special Concern or Threatened or Endangered Species.

1.6 Site Drainage

The Facility stormwater drainage areas, referred to as Discharge Area 001 and Discharge Area 002 are as follows:

- **Outfall 001** receives stormwater from paved areas north of the Bus Maintenance Garage, RTL Carhouse, and portions along the sides of the Buildings (Discharge Area 001). Stormwater is collected in a series of catch basins and manholes that are connected to the BWSC storm drain on West 4th Street. The sampling location for Outfall 001 is located in a catch basin near the gates employee entrance.
- **Outfall 002** receives stormwater from all areas south of Discharge Area 001 and includes the paved areas associated with the Groundwater Remediation Plant, the Main Entrance Parking Lots, the Tire Shop and the Signal Repair Building. The sampling location for Outfall 002 is just south of the Signal Repair Building.

The Facility stormwater drainage system line is connected to the Boston Water and Sewer Commission (BWSC) MS4 stormwater management system. According to Frank McLaughlin, BWSC Senior Engineer, all stormwater runoff originating from the Facility, including runoff collected in roof drains, will flow to the storm drains and the associated MS4 stormwater drainage system, which discharges directly to the Inner Boston Harbor – Fort Point Channel.

1.7 General Site Location Map

A Site Location Map and Aerial Map are included in Figures 1 and 2 of the SWPP Plan.

1.8 Site Map

A Site Map is included in Figure 3 of the SWPP Plan.



2. POTENTIAL POLLUTANT SOURCES

This Section describes all Facility areas where industrial materials or activities are exposed to stormwater:

- Industrial materials or activities include, but are not limited to: material handling equipment or activities; industrial machinery; raw materials; industrial production and processes; and intermediate products, by products, final products, and waste products.
- Material handling activities include, but are not limited to: the storage, loading and unloading, transportation, disposal or conveyance of any raw material, intermediate product, final product or waste product.
- For structures located in areas of industrial activity, the structures themselves are potential sources of pollutants. This could occur, for example, when metals such as aluminum or copper are leached from the structures as a result of acid rain.

For each area identified, this section identifies industrial activities, potential pollutants, spills and leaks, unauthorized non-stormwater discharges, salt storage, stormwater sampling data and descriptions of control measures.

The primary activities conducted at the Cabot Yard are maintenance/repairs of MBTA buses, subway car components and non-revenue vehicles. Most of the industrial activities take place in the Bus Maintenance Garage, RTL Carhouse and Automotive Repair Shop. Vehicle maintenance and cleaning are not potential sources of stormwater pollution at the Facility. All repairs and cleaning of vehicles and parts take place inside the Buildings.

The activities and types of pollutants that could impact stormwater at the Facility include product offloading/transfers and outside storage of oils, parts and hazardous chemicals. Releases inside the Bus Repair Shop maintenance and steam cleaning areas discharge to floor drains connected to one of four OWS systems that discharge to the MWRA sewer. Releases inside the Bus Maintenance Garage, RTL Carhouse and Automotive Repair Shops would be contained within each Building and spills would be cleaned up using absorbent material. Consequently, these activities would not impact stormwater.

- The Bus Maintenance Garage. The Garage services and maintains MBTA/s compressed natural gas (CNG) fueled buses. Operations include inspections, routine and heavy maintenance, preventative maintenance, air conditioning service, brake repair, parts washing, fueling, exterior and interior bus cleaning, automobile refueling and overnight bus parking. Most of the aboveground storage tanks (ASTs) for the building are located inside and would not impact stormwater. Two ASTs for waste oil and waste antifreeze are located outside at the south end of the building in a secondary containment structure. There are also three (3) underground storage tanks (USTs) containing gasoline and diesel fuel, located outside the building. Leaks from fuel delivery vehicles or failure of transfer hoses, pumps and connections during deliveries and off-loading waste products are potential sources of stormwater pollution.
- The RTL Carhouse. The Carhouse provides repair and maintenance of the Red Line subway cars. The Carhouse is also used for overnight and off-peak storage of Red Line trains. The primary activities conducted at the RTL Maintenance Facility include inspections, preventive maintenance, repair functions, railcar washing, interior railcar cleaning, railcar painting and railcar storage. Railcar maintenance and repair include routine maintenance, truck truing and replacement, limited parts washing, brake repair, air conditioning service and compressor oil, filter, contact and battery replacements, changes, and additions. Similar to the Bus Maintenance Garage, all maintenance and vehicle washing takes place inside the building. There are no fueling operations conducted at the Carhouse and there are no storage tanks outside the building.



• The Automotive Repair Shop. The Shop operates 5 days per week, 8 hours per day. The primary activities conducted are inspections, preventive maintenance, repair functions, air conditioning service, minor parts cleaning and manual emissions testing. Automotive repairs include routine maintenance, limited parts washing, brake repair, and fluids, filter, tire and battery replacement. There are three exterior ASTs containing antifreeze, waste antifreeze and waste oil, located in a secondary containment structure. An exterior gasoline dispenser is located at the Shop.

For each area identified, this section identifies industrial activities, potential pollutants, spills and leaks, unauthorized non-stormwater discharges, salt storage, stormwater sampling data and descriptions of control measures.

2.1 Potential Pollutants Associated with Industrial Activity or Spills / Leaks

Stormwater runoff from the Facility discharges to an MS4 stormwater system. Control measures have been implemented at the facility to minimize pollutant discharges to stormwater. A pollutant is defined by the USEPA as dredged spoil, solid waste, filter backwash, sewage, garbage, sewage sludge, chemical wastes, biological materials, wrecked or discarded equipment, rock, sand, cellar dirt, and industrial, municipal and agricultural waste discharged into water.

Table 1 (below) describes the industrial activities and materials that may be exposed to stormwater, areas with a potential for spills and/or leaks to contribute to stormwater pollution, associated pollutants, a history of past leaks and/or spills associated with these activities/areas and the potentially impacted outfalls.

The Facility has not experienced a significant spill of oil or hazardous materials within the past three (3) years in areas that are exposed to stormwater or that otherwise drain to a stormwater conveyance system. Note that significant spills and leaks include, but are not limited to, releases of oil or hazardous substances in excess of quantities that are reportable under CWA Section 311 (see 40 CFR 110.6 and 40 CFR 117.21) or Section 102 of the Comprehensive Environmental Response, Compensation and Liability Act (CERCLA), 42 USC §9602.

Significant spills or releases will be documented in Appendix A of this Plan on Form A.1, "List of Significant Spills or Leaks." This table and any associated spill forms/information will be kept with the SWPP Plan.



| TABLE 2.1: INDUSTRIAL ACTIVITIES WITH A POTENTIAL FOR EXPOSURE TO STORMWATER | | | | | | | |
|--|---|-------------------------|--------------------|-------|-------------------------|------|-----------------------------------|
| Materials, Activities or Structures | Associated Pollutants | Likelihood Stormwate | l of er Contact | | Past Sigi Spill or L | | Potential Outfalls Impacted |
| Solid Waste Rolloffs/Dumpster | Oil, Particulate | 🗌 High | Medium | 🛛 Low | 🗌 Yes | 🛛 No | 001 and 002 |
| Scrap Metal Rolloffs/Dumpsters | Oil, Metals | 🗌 High | Medium | 🛛 Low | 🗌 Yes | 🛛 No | 001 and 002 |
| Vehicle Storage Areas | Diesel, Gasoline, Oil, Transmission Fluid, Grease | 🗌 High | ☐ Medium | 🛛 Low | 🗌 Yes | 🛛 No | 001 and 002 |
| Fuel Alley UST and Loading/Unloading Activities | Oil | 🗌 High | 🛛 Medium | Low | 🗌 Yes | 🛛 No | 001 |
| Vehicle Maintenance ASTs and Loading/Unloading Activities | Oil, Transmission Fluid, Antifreeze, and Waste Oil | 🗌 High | 🛛 Medium | Low | 🗌 Yes | 🛛 No | 001 |
| Various Parts Storage | Oil | 🗌 High | Medium | 🛛 Low | 🗌 Yes | 🛛 No | 001 and 002 |
| Vehicle Washing | Soap/Detergents and Oil | 🗌 High | Medium | 🛛 Low | ☐ Yes | 🛛 No | 001 |



2.2 Unauthorized Non-Stormwater Discharges Documentation

Discharges of wash water from vehicle, equipment or tank leaning operations is specifically prohibited for Section P Facilities. These types of discharges must be covered under an individual Nation Pollution Discharge Elimination System (NPDES) permit or discharged to the sewer system under a sewer use permit. Other options include wash water recycling or containment and off-site disposal. Facility wash water is generated from exterior washing of busses in the enclosed Wash Alley. The rinse water from the system is collected in trench drains and sent to the oil/water separator, prior to being discharged to the municipal sewer system under the MWRA sewer use permit. Wash water is also generated from the interior vehicle washing which is performed inside the maintenance building. The wash water discharges to MWRA and does not comingle with stormwater.

There must be no unauthorized stormwater discharges from the Facility. Stormwater permit outfalls must be evaluated and potentially tested for the presence of non-stormwater discharges. As a result, the Facility must perform and document an evaluation of its outfalls at the facility during dry weather conditions.

A non-stormwater discharge assessment can be performed by conducting a visual assessment of Facility outfalls during dry weather conditions and to document the observations. As a rule, the discharge points should be dry during a period of extended dry weather. Note that additional testing (such as dye testing) may be necessary to verify the origin of any non-stormwater discharge observed in the stormwater conveyance system during dry weather.

Several non-stormwater discharges are allowable under the stormwater permit program in Massachusetts. Authorized non-storm discharges include the following:

- Discharges from emergency/unplanned fire-fighting activities
- Fire hydrant flushings
- Potable water, including water line flushings
- Uncontaminated condensate from air conditioners, coolers/chillers, and other compressors and from the outside storage of refrigerated gases or liquids
- Irrigation drainage and landscaping water provided all pesticides, herbicides, and fertilizers have been applied in accordance with the approved labeling
- Pavement wash waters where no detergents or hazardous cleaning products are used, and the wash waters do not come into contact with oil and grease deposits, sources of pollutants associated with industrial activities, or any other toxic or hazardous materials, unless residues are first cleaned up using dry clean-up methods and you have implemented appropriate control measures to minimize discharges of mobilized solids and other pollutants
- Routine external building washdown/power wash water that does not use detergents or hazardous cleaning products
- Uncontaminated ground water or spring water
- Foundation or footing drains where flows are not contaminated with process materials
- Incidental windblown mist from cooling towers that collects on rooftops or adjacent portions of your facility, but not intentional discharges from the cooling tower

The above discharges are either not applicable to the Facility or occur infrequently.

To document that the Facility has no unauthorized stormwater discharges, an evaluation must be documented on Form B.4, Non-Stormwater Discharge Monitoring/Assessment. Any identified non-stormwater discharge (other than the authorized discharges mentioned above) observed during this evaluation must be corrected and eliminated.



2.3 Salt

There are no bulk salt storage piles at the Facility. Although salt is used at the Facility for deicing during the winter months, it is managed in small wooden containment units on the exterior of the Facility to eliminate any stormwater pollution resulting from on-site storage.

2.4 Sampling Data Summary

Sector-specific stormwater sampling/monitoring, such as numeric effluent limitation guidelines (ELGs) or water quality-based effluent limitations (benchmark sampling), is not required for Sector P Facilities. However, the 2021 MSGP requires Indicator Monitoring (IM) on a quarterly basis for pH, Chemical Oxygen Demand (COD) and Total Suspended Solids (TSS). In addition, stormwater from the Facility discharges via the MS4 to the Inner Boston Harbor – Fort Point Channel, which is designated as "water quality impaired" by the MassDEP. For these monitoring requirements, refer to Sections 3.15 and Sections 3.16, respectively. Also refer to Section 4.4 for general sampling requirements.



3. STORMWATER CONTROL MEASURES

In accordance with Part 2 of the Permit, Facilities must design, install and implement stormwater control measures to (1) minimize exposure, (2) comply with applicable water quality-based benchmarks or effluent limits and (3) meet applicable non-numeric effluent limits. Note that Criterion #2 is not applicable because there are no benchmarks or effluent limits for Sector P Facilities.

3.1 Signage to Identify Permit Coverage

A sign must be posted to communicate to the public that the Facility has permit coverage under the 2021 MSGP. The sign must be in a publicly accessible location, in close proximity to the Facility containing a font large enough to be viewed from a public right-of-way. The sign must also be periodically reviewed and maintained to ensure that it remains legible, visible, and factually correct. At minimum, the sign must include:

- The following statement: "[Name of facility] is permitted for industrial stormwater discharges under the U.S. EPA's Multi-Sector General Permit (MSGP)";
- The Facility NPDES ID number;
- A contact phone number for obtaining additional facility information
- An1.3.5.4 One of the following:

(a) The Uniform Resource Locator (URL) for the SWPPP (if available), and the following statement: "To report observed indicators of stormwater pollution, contact (optional: include facility point of contact and] EPA at: [include the applicable MSGP Regional Office contact information found at https://www.epa.gov/npdes/contact-us-stormwater#regional) or

(b) The following statement: "To obtain the Stormwater Pollution Prevention Plan (SWPPP) for this facility or to report observed indicators of stormwater pollution, contact [optional: include facility point of contact and] EPA at (include the applicable MSGP Regional Office contact information found at https://www.epa.gov/npdes/contact-us-stormwater#regional)

Note that public signage is not required where other laws or local ordinances prohibit such signage, in which case the Facility SWPPP would provide a brief explanation for why a sign could not be posted and a reference to the law or ordinance.

The Facility sign is located at the entrance to the Facility and is visible from Dorchester Avenue.

3.2 Non-Numeric Technology-Based Effluent Limits

The objectives of the Facility stormwater control measures are to minimize exposure and comply with other nonnumeric technology-based effluent limits. Non-numeric technology-based effluent limits include the following:

- Minimize exposure to stormwater
- Implement good housekeeping measures
- Conduct routine preventative maintenance and inspections
- Provide spill prevention and response procedures
- Implement erosion and sediment controls
- Manage runoff
- Manage salt storage piles or piles containing salt
- Conduct employee training
- Identify non-stormwater discharges
- Control dust generation and vehicle tracking of materials
- Comply with numeric effluent limitations



Stormwater control measures can be both structural and non-structural. Most of the stormwater control measures implemented at the Facility are non-structural and consist of Best Management Practices (BMPs) described below.

3.3 Minimize Exposure

The following exposure control measures are in place at the Facility to minimize the potential for stormwater pollution:

- Petroleum products, chemicals, products and wastes (hazardous and non-hazardous) are stored either in double-walled aboveground storage tanks (ASTs), within an exterior enclosure, or stored inside the Facility. These products, chemicals or minor spills resulting from use would not be exposed to stormwater
- All maintenance/repair operations are performed indoors where spills and releases would be directed to floor drains that are connected to oil/water separators, which discharge to the sanitary sewer.

3.4 Good Housekeeping

The following good housekeeping control measures include the following BMPs:

- Petroleum products, chemicals, and waste containers are kept closed when not in use
- Debris and trash observed around the Facility is removed as soon as possible
- Spill kits are accessible and near areas where releases could occur, such as product loading and unloading areas, outside petroleum and chemical storage areas and the bus parking area
- Materials are stored in the original purchased containers that are chemically compatible, Steel containers, if stored temporarily outside, are kept on pallets to prevent corrosion (which can result when contains come into contact with ground moisture)

3.5 Maintenance

The following maintenance control measures and BMPs are conducted during routine inspections:

- Monthly inspections are performed by designated Facility personnel to identify potential spills and other conditions that have the potential for stormwater exposure. The Environmental Compliance Officer is responsible for verifying that the inspections are carried out by reviewing the completed inspection forms
- Quarterly SWPP Plan inspections are performed by a SWPP Team member or designee to observe the effectiveness of the control measures

3.6 Spill Prevention Measures

In addition to the BMPs described above, additional spill prevention measures have been implemented for aboveground storage tanks (ASTs) and USTs stored outside the Facility, which have the greatest potential to impact stormwater in the event of a spill or release.

Facility ASTs and USTs spill prevention measures include the following:

- Tanks are equipped with an automatic tank gauging system, which continuously monitors for interstitial leaks and high-level and allows for product reconciliation
- Monthly visual inspections are performed on exposed piping systems



Product delivery, loading and unloading of bulk petroleum products, chemicals and wastes can result in significant spills and releases to stormwater and the outfall in the event of a transfer hose or pump failure. Additional measures taken to minimize and/or prevent stormwater impact include:

- Standard procedure requires that the oil delivery trucks have automatic shut-off valves
- During deliveries, the delivery truck operator must use dry shut-off valves or use a pail to catch drips when breaking hose connections
- All delivery drivers must use appropriate spill prevention/containment procedures, including the
 placement of absorbent pads and 5-gallon buckets under fill pipes and vent pipers before off-loading
 begins

3.7 Spill Response Procedures

Spill absorbent pads and other response equipment are maintained at the Facility. Additional as-needed spill equipment is available. A variety of spill response and emergency equipment for containment and cleanup of oil or hazardous material spills include, but are not limited to the following:

- Containment booms, dikes, or pillows
- Spark-proof shovel
- Buckets/drums
- Reeled caution tape
- Chemical splash goggles
- Protective coveralls and aprons
- Gloves
- Vinyl overboots
- Barricades with warning signs ("Danger Chemical Spill")
- Hazardous material labels
- Guidebook/instruction manual

During actual spill events involving petroleum products, chemicals and waste materials, the appropriate response shall be based on spill volume estimates, the severity of the material (the physical/chemical risk involved), the location/impact of the spill, and the tools/resources available. Communication and coordination is essential, not only among MBTA personnel, but with outside parties who may be called in to assist in the response or control the spill. Spill response procedures are required. MBTA personnel will be knowledgeable of the location of the nearest communication system (i.e., telephone, cellular telephone, or walkie-talkie).

Any person who observes a spill or leak will immediately notify the Operations Control Center with information on the nature and location of the spill. Operations Control Center, acting as the Primary Emergency Coordinator, will implement oversight responsibilities and established notification protocols. Note that in the event that the Operations Control Center is unavailable, an Alternate Emergency Coordinator will be called.

Upon arrival, the Emergency Coordinator will immediately assess the spill. Based on the initial assessment, the Emergency Coordinator will:

- Move all non-emergency response personnel away from the spill and isolate/secure the incident area
- Assess the need for evacuation and implement evacuation procedures (if necessary)
- Contact external contacts with details of the initial assessment and a spill contractor, as necessary
- Determine the need for release notification and notify the required authorities within the required time frame as determined necessary
- Complete all containment and cleanup activities, serving as a liaison with the spill contractor
- Assign other necessary duties, based on an assessment of the incident



A table of internal and external emergency contacts is provided below:

| TABLE 3.1: INTERNAL AND EXTERNAL CONTACTS LIST | | | | | | | | |
|--|---|--|---|--|--|--|--|--|
| Contact | Location | Telephone | When to Contact | | | | | |
| Internal Contacts | | | | | | | | |
| SPCC/Emergency Coordinator – Primary (Operations Control Center) | High Street Boston, MA | (617) 222-5278 | Immediately for any oil spill that poses an emergency or potential emergency condition | | | | | |
| SPCC/Emergency Coordinator – Alternate | High Street Boston, MA | (617) 222-5608 | Immediately for any oil spill that poses an emergency or potential emergency condition | | | | | |
| MBTA Police | 240 Southampton Street Boston, MA | (617) 222-1212 | Immediately for any oil spill that poses an emergency or potential emergency condition | | | | | |
| MBTA Environmental Department | 10 Park Plaza Boston, MA | (617) 222-4376 Environmental Hotline | Immediately for any oil spill that poses an emergency or potential emergency condition | | | | | |
| External Contacts | • | · | | | | | | |
| National Response Center | NA | (800) 424-8802 | Immediately for any federal reportable quantity of oil | | | | | |
| MassDEP Emergency Response Section | Northeast Regional Office (NERO) 205B Lowell Street Wilmington, MA 01887 | (888) 304-1133 | Immediately, when an oil creates an oily sheen on water or within two (2) hours of a spill of ten (10) gallons or greater | | | | | |
| Massachusetts Water Resources Authority (MWRA) Sewer Operations Control Center | 2 Griffin Way Boston, MA 02150 | (617) 305-5940 (24-Hour Hotline) | Immediately for releases to the MWRA system | | | | | |
| Fire / Police Department | | 911 | Immediately | | | | | |
| Ambulance | | 911 | In the event of non-minor injuries | | | | | |

All reportable spills and releases of significant materials will be documented and records retained as part of the SWPP Plan. Spill reports will include the date, time and location of the incident, estimated volumes and contents of the spill/release, weather conditions, response procedures, parties notified and any recommended revisions to the BMP program, operating procedures and/or equipment needed to prevent recurrence.

3.8 Erosion and Sediment Control

Catch basins are inspected on a quarterly basis during visual assessments and routine inspections for debris, sediment buildup or any evidence of blockage. If found, corrective measures will be implemented in accordance with procedures described in Section 6 of the Plan.



3.9 Management Runoff

Paved areas of the Facility are graded to direct runoff into catch basins that connect to the stormwater drainage system. This system connects to the MS4, which travels east of the Facility and ultimately discharges to the Inner Boston Harbor – Fort Point Channel.

There are no salt storage piles or bulk storage of salt at the Facility. See Section 2.4.

3.10 Dust Generation and Vehicle Tracking of Industrial Materials

Bus parking, vehicle traffic and Facility activities occur on paved portions of the site or inside the Facility; therefore, dust generation and tracking is nominal. Additionally, buses are routinely washed in the Wash Alley to minimize the tracking of dust on and off the site.

3.11 Employee Training

Training is required for Stormwater Pollution Prevention team members identified in Section 1.4 and those Facility personnel who engage in activities that may impact stormwater. These individuals will receive initial and annual refresher training as needed in the area of stormwater pollution prevention and response. The Facility Manager is responsible for ensuring that the stormwater training is conducted.

The initial and annual refresher training must include the following information:

- An overview and contents of the SWPP Plan
- Oil and chemical storage locations
- Spill response procedures, good housekeeping, maintenance requirements, and material management practices
- The location of all controls on the site required by this permit, and how they are to be maintained
- Monitoring and inspections requirements
- Emergency and spill response procedures
- Reporting and documentation

See Form C.2, the Employee Training Log, located in Appendix C of the Plan.

3.12 Sector-Specific Non-Numeric Effluent Limits

The non-numeric or technology-based effluent limits for Sector P Facilities include the following (see Part 8, Subpart P of the 2021 MSGP):

- Implement BMPs and control measures described in Sections 3.2 through 3.5 to minimize stormwater exposure during Facility operations presented in Table 2.1
- Provide employee stormwater training at least once a year

3.13 Numeric Effluent Limitations Based on Effluent Limitations Guidelines

Sector P Facilities are not subject to numeric effluent limitation guidelines (ELGs).

3.14 Water Quality-Based Effluent Limitations

There are no water quality-based effluent limitations (benchmark sampling) for Sector P Facilities.



3.15 Indicator Monitoring

All Sector P Facilities are required to conduct indicator monitoring (IM) of stormwater discharges for three the following parameters:

- pH (Method Number 150.1)
- Total Suspended Solids (Method Number 160.2/2540D)
- Chemical Oxygen Demand (Method Number 5220D)

Note that IM is "report-only" and is neither benchmark monitoring nor an effluent limitation. Indicator monitoring parameters do not have thresholds or baseline values for comparison, nor do they necessarily trigger follow-up action. The data is intended to be used as a baseline and to help identify any issues before they become potential water quality problems. Evaluating the IM data over time for fluctuating values or unusual trends can help determine if any additional best management practices or revisions to the SWPPP are necessary. It is important to note that IM is a permit condition and failure to conduct IM is a permit violation. Additionally, the requirement to control stormwater discharge as necessary such that the receiving water of the United States will meet applicable water quality standards still applies.

Stormwater discharge IM for pH, TSS, and COD must be conducted each quarter, beginning in the first full quarter of permit coverage. Samples must be analyzed consistent with 40 CFR Part 136 analytical methods.

Note that IM for 16 individual priority pollutant Polycyclic Aromatic Hydrocarbons (PAH) is also a requirement for Sector P Facilities with stormwater discharges from paved surfaces that are sealed or re-sealed with coal-tar sealcoat where industrial activities are located. This requirement does not apply to the Facility.

3.16 Water Quality Standards

The Facility ultimately discharges stormwater to the Inner Boston Harbor – Fort Point Channel, which is designated as "water quality impaired" by the MassDEP. Annual stormwater monitoring for the following water quality parameters are required:

- Phosphorus, Total (Method Number 365. 1; 365.2; 365. 3)
- Nitrogen, Total (Method Number 351. 1; 351.2; 353. 2)
- Enterococcus (Method Number 1106.1; 1600)
- Fecal Coliform (Method Number 1680; 1681)

Monitoring is required annually in the first year of permit coverage and again in the fourth year of permit coverage as follows, unless a pollutant is detected causing an impairment, in which case annual monitoring must continue. The first annual sample must be taken in the first year of permit coverage, which begins in the first full quarter following May 30, 2021. All pollutants causing impairments must be monitored, using a standard analytical method, provided one exists (see 40 CFR Part 136), once at each discharge point (except substantially identical discharge points) discharging stormwater to impaired waters without an EPA-approved or established TMDL.

- If monitoring results indicate the monitored pollutant is not detected (or is within the acceptable range for a given parameter for the waterbody to meet its designated use), monitoring for that pollutant can be discontinued for the next two years; however, monitoring for that pollutant must resume in year four of permit coverage.
- If monitoring results indicate that the monitored pollutant is detected in your stormwater discharge (or is outside the acceptable range for a given parameter). Monitoring must be continued until no longer detected through year four of permit coverage



Annual monitoring must resume in your fourth year of permit coverage for another year for a sub-set of parameters monitored for in the first monitoring year. In the fourth year of permit, monitoring must be conducted for all pollutants causing impairment(s) that are associated with your industrial activity.



4. SCHEDULES AND PROCEDURES FOR MONITORING

This Section provides information on monthly facility inspections, quarterly visual stormwater assessments, quarterly site inspections, corrective actions and recordkeeping.

4.1 Monthly Facility Compliance Inspections

Monthly inspections are conducted by designated MBTA personnel to observe evidence of spills, staining, corrosion, damage to equipment or containers and other conditions that could result in environmental impact or noncompliance. These inspections also serve to observe the implementation of stormwater BMPs and document maintenance or operational deficiencies in the following areas:

- Areas where industrial materials or activities are exposed to stormwater
- Areas identified in the Plan and those that are potential pollutant sources identified in Table 2.1
- Areas where spills and leaks have occurred in the past three years
- Discharge points and catch basins
- Control measures (See Sections 3.2 through 3.5)
- Offsite tracking of industrial or waste materials, or sediment where vehicles enter or exit the site
- Tracking or blowing of raw, final or waste materials from areas of no exposure to exposed areas

In addition to the monthly inspections, MassDEP hazardous waste regulations (310 CMR 30.0000) require Large Quantity Generators (LQGs) and Small Quantity Generators (SQGs) of hazardous waste and/or waste oil to conduct weekly inspections of containers and accumulation areas. The purpose of these inspections is to observe the condition and management of containers, verify that proper signage and labeling is in place and to ensure there is adequate spill containment materials nearby.

Note that the results of these inspections are conducted and uploaded electronically. As such, a hard-copy inspection checklist is not included in the Plan.

4.2 Quarterly Visual Assessment of Stormwater Discharges

During normal daylight Facility operating hours, a member of the Facility SWPP Team or designee must perform a quarterly visual assessment of its stormwater discharges. The facility is required to perform and document a visual examination of the stormwater discharged from Facility Outfalls 001 and 002 on a quarterly basis (i.e., four times per year) during a storm event. The location of these outfalls are shown on Figure 3, Site Plan. Note that each outfall is accessed by a stormwater catch basin (the last catch basin that all on-site stormwater catch basins flow into, prior to discharge to the municipal MS4 system). The assessments must be conducted once in each of the following three-month periods: January through March, April through June, July through September, and October through December.

Stormwater should be collected in a clear clean sample containers (or clear ziplock bags), and the sample should be visually inspected for observations of color, odor, clarity, floating solids, settled solids, suspended solids, foam, oil sheen, and other obvious indicators or stormwater pollution. The observations must be documented on Form B.3 in Appendix B, and the completed forms should be maintained on-site in the SWPP Plan.

Samples must be collected from a measurable storm event that produces an actual discharge and that is preceded by at least 72 hours in which no stormwater discharge has occurred. Sampling should begin within 30 minutes of a storm event discharge. If it is not possible to collect the sample within the first 30 minutes of a storm event discharge, the sample must be collected as soon as practicable. In the case of snowmelt, the motoring must be performed at any time that a measurable discharge occurs.



Corrective action must be implemented to address any unauthorized discharges or lack of BMP implementation/maintenance identified during a visual assessment. Corrective action documentation must be promptly initiated and corrective action completed within 14 days of the inspection.

4.3 Monitoring

The stormwater from the Facility will discharge via the MS4 to the Inner Boston Harbor - Fort Point Channel, which has been identified by MassDEP as impaired for Phosphorus, Nitrogen, Enterococcus and Fecal Coliform. As such, monitoring for this pollutant is required during one of the quarterly monitoring events each year (i.e. once per year). In addition, IM monitoring for pH, Chemical Oxygen Demand (COD) and Total Suspended Solids (TSS) is required quarterly.

The stormwater discharge from Outfalls 001 and 002 must be sampled and analyzed annually during a representative storm event. A representative storm event is one that produces an actual discharge and that is preceded by at least 72 hours (three full days) in which no stormwater discharge has occurred. Sampling should begin within 30 minutes of a qualifying storm event discharge (greater than 0.1 inches of rain). If it is not possible to collect the sample within the first 30 minutes of a storm event discharge, the sample must be collected as soon as practicable. In the case of snowmelt, the motoring must be performed at any time that a measurable discharge occurs.

Arrangements must be made with a laboratory in advance of sampling. Sampling containers provided by the laboratory must be used for collecting samples. The sampling containers must be appropriately labeled and transported on ice to the laboratory with a completed chain-of-custody form. Since some stormwater monitoring parameters have short holding times, the samples must be sent to the laboratory for analysis as soon as possible. Required analytical parameters, sampling frequency, and holding times are included in the following table:



| Table 4.1: ANALYTICAL PARAMETERS FOR STORMWATER MONITORING | | | | | | |
|---|---------------------------------|-----------|-------------|---|--|--|
| Monitoring and Sample Location | Parameter (units) | Schedule | Sample Type | Holding Time | | |
| Indicator Monitoring Outfalls 001 and 002 | рН | | | ASAP (preserved with ice) | | |
| | Chemical Oxygen Demand (COD) | Quarterly | Grab | 28 days (preserved with H2SO4 to pH<2 and ice) | | |
| | Total Suspended Solids (TSS) | | | 7 days (preserved with ice) | | |
| Annual Monitoring Outfalls 001 and 002 | Nitrogen, Total | | | 28 days (preserved with H_2SO_4 to pH < 2 and ice) | | |
| | Phosphorus, Total | Annually | Grab | 28 days (preserved with H_2SO_4 to pH < 2 and ice) | | |
| | Enterococcus | | | 8 hours (preserved ice) | | |
| | Fecal Coliform | | | 8 hours (preserved ice) | | |

While Indicator monitoring is for internal use only, the analytical results of annual monitoring must be submitted to the USEPA using the agency's Net Discharge Monitoring Report (DMR) system (available at www.epa.gov/netdmr) no later than 30 days after receiving the laboratory results. The parameters required to be monitored and the frequency should be prepopulated on the electronic DMR form based on the information provided by the NOI included in Appendix C.

4.4 Recordkeeping

All inspections will be documented and include at a minimum, the following information:

- Date of inspection
- Name of inspector
- Areas inspected
- Deficiencies or problems identified and individuals notified
- Corrective actions to be taken

Completed inspection forms must be signed by an SWPP Team Member. A follow-up report may also be completed by a SWPP Team Member to document and track the completion of the corrective action(s), if required. Copies of the SWPP Plan (including any modifications made during the term of a permit), inspection records, corrective actions, all required reports and certifications, and records of all monitoring data must be kept for a period of at least three years after the permit expires or is terminated.



5. DOCUMENTATION TO SUPPORT ELIGIBILITY CONSIDERATIONS UNDER OTHER FEDERAL LAWS

5.1 Documentation Regarding Endangered Species

The MBTA evaluated for the potential effects of stormwater discharges and discharge-related activities on endangered and threatened species and critical habitat. A report generated by the U.S. Fish and Wildlife Service (FWS) Information, Planning, and Consultation (IPaC) System that documents the action area and the query results is included in Appendix E. In addition, the MBTA has reviewed species and critical habitat information on the National Marine Fisheries Service (NMFS) website.

The research identified the potential for endangered or threatened species or their critical habitat in the action area (Northern Long-eared Bat). The MBTA Cabot Yard meets Criterion C Eligibility Requirements of the MSGP since there are no discharge-related activities planned to occur during permit coverage that could adversely affect this federally-listed endangered species or its critical habitat in the action area. Documentation from the IPaC System, which confirms Criterion C Eligibility Requirements, is included in Appendix C.

5.2 Documentation Regarding Historic Properties

Section 106 of the National Historic Preservation Act (NHPA) requires Federal agencies to take into account the effects of Federal "undertakings", such as the issuance of this permit, on historic properties that are either listed or eligible for listing on the National Register of Historic Places. The facility meets the eligibility requirements for Criterion A of the MSGP, which states "There is no potential of an adverse effect on historic properties because there will be no new subsurface control measures (which includes stormwater conveyances) constructed or installed."



6. CORRECTIVE ACTIONS

If a condition of non-compliance is identified during site inspections, stormwater assessment or monitoring activities, the condition must be identified and documented within 24 hours. These conditions include the following:

- Unauthorized discharges
- Leaks, spills or releases
- Control measures or BMPs that are not effective for preventing stormwater discharges
- Control measures that are not operated or maintained properly
- BMPs that are not being implemented

Any corrective action required to address non-compliance issues must be identified and documented within 14 days of the discovery of the non-compliance condition. Corrective actions may include revisions to the SWPP Plan and implementation of new stormwater management controls. Ideally, implementation of the correction(s) required to bring the Facility into compliance will be completed before the next qualifying stormwater event (or as soon as practicable). All revisions to the SWPP Plan will be recording in Form B.1: SWPP Plan Revision Log, located in Appendix B of the Plan.



7. SWPP PLAN CERTIFICATION

It is the policy of the MBTA to conduct operations at its Facility in an environmentally safe and responsible manner. This policy is intended to be implemented through compliance with environmental regulations, an active industrial hygiene and safety program, well-designed and maintained facilities, trained employees and detailed pollution prevention and emergency response planning. As such, the MBTA is committed to complying with the terms and conditions outlined and specific by the 2021 MSGP for Stormwater Discharges Associated with Industrial Activities, to which it is subject.

The goal of this SWPP Plan is to minimize the potential for pollution from Facility stormwater discharges from entering surface water by minimizing the pollutants contained in stormwater discharges. This SWPP Plan describes the systems to be used to achieve this goal. It is the responsibility of the Managers, Supervisors, employees, contractors, and emergency responders to be familiar with the SWPP Plan, to use the systems described in it, and in the event of an incident, to implement the appropriate response and notification procedures.

7.1 Certification Statement

The signature below constitutes MBTA Facility Management, Eligibility, and Non-Stormwater regulations and the 2021 USEPA NPDES Multi-Sector General Permit for Stormwater Discharges Associated with Industrial Activities (MSGP).

SWPP PLAN CERTIFICATION

I certify under penalty of law that this document and all attachments were prepared under my direction or supervision in accordance with a system designed to assure that qualified personnel properly gathered and evaluated the information contained therein. Based on my inquiry of the person or persons who manage the system, or those persons directly responsible for gathering the information, the information contained is, to the best of my knowledge and belief, true, accurate, and complete. I am aware that there are significant penalties for submitting false information, including the possibility of fine and imprisonment for knowing violations.

| Name: | Steve Hicks | | Chief Mechanical Officer | |
|------------|-------------|---------|--------------------------|--|
| Signature: | A. And | Date: _ | May 30, 2021 | |



SWPP PLAN FIGURES AND ATTACHMENTS

FIGURES:

- 1: Site Location Map
- 2: Site Aerial Map
- 3: Site Plan

ATTACHMENT A: Spill Reporting A.1: List of Significant Spills or Leaks A.2: Information Provided to the National Response Center in the Event of a Discharge

ATTACHMENT B: Stormwater Checklists and Other Documentation

- B.1: SWPP Plan Revision Log
- B.2: Employee Training Log
- B.3: Quarterly Stormwater Discharge Visual Assessment Form
- B.4: Non-Stormwater Discharge Monitoring / Assessment Form
- ATTACHMENT C: Endangered Species Information (Criterion A)

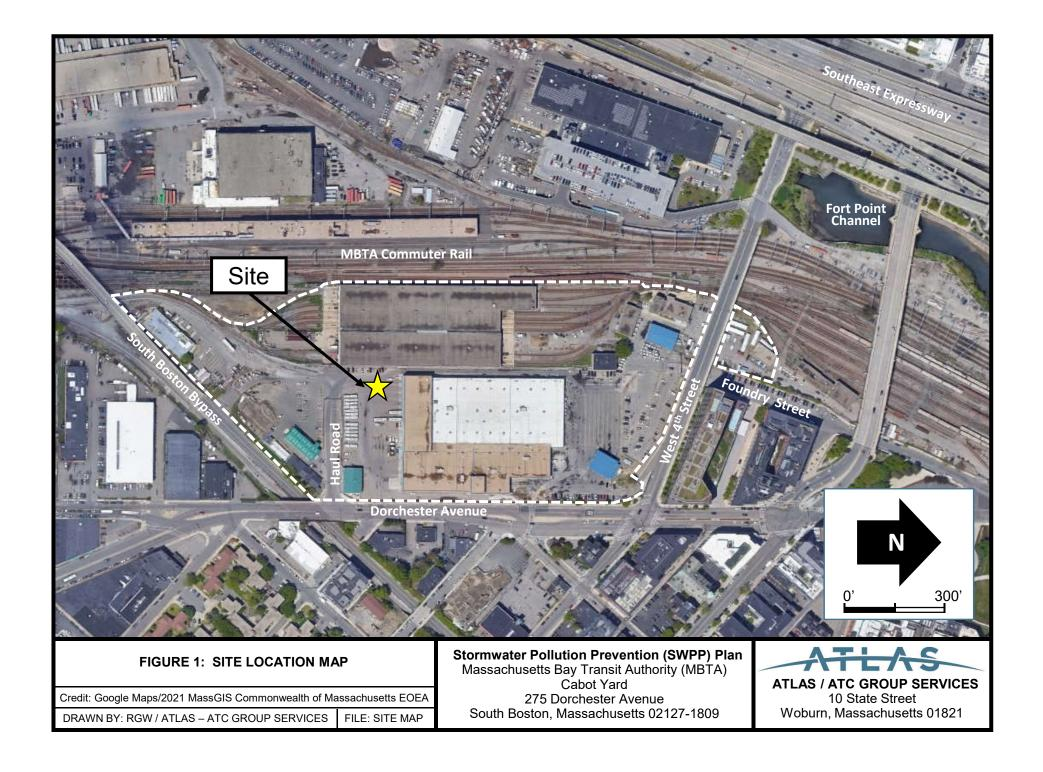
ATTACHMENT D: Stormwater Notice of Intent and MSGP Permit D.1: Notice of Intent D.2: MSGP Permit

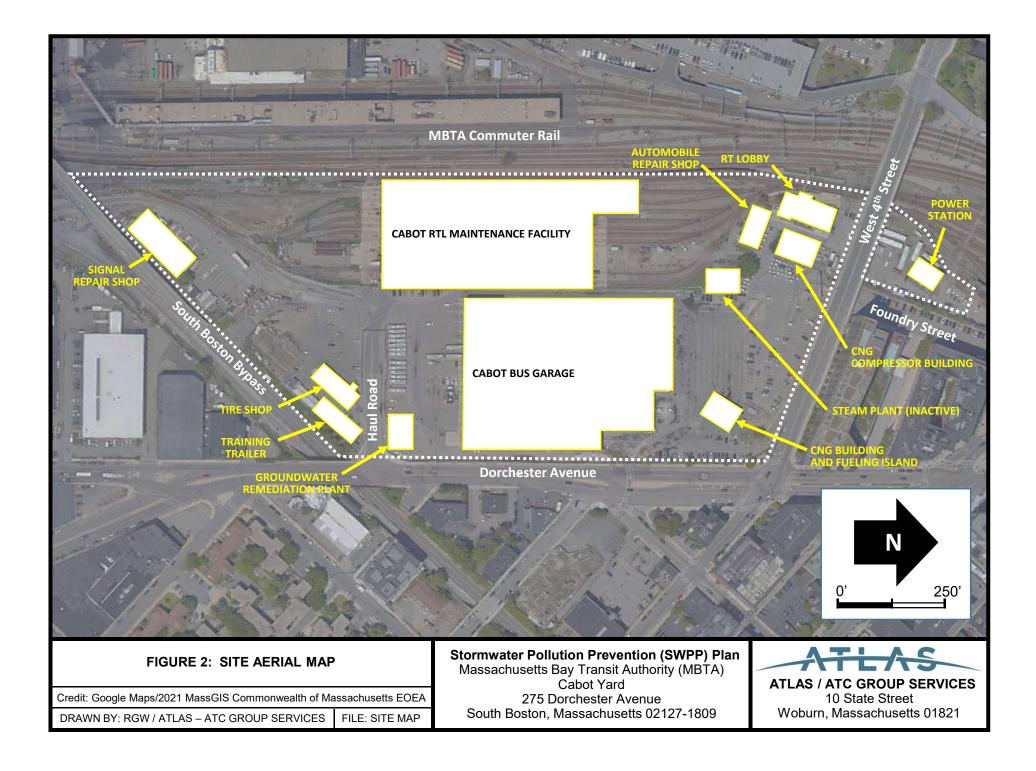
 \mathbf{T}

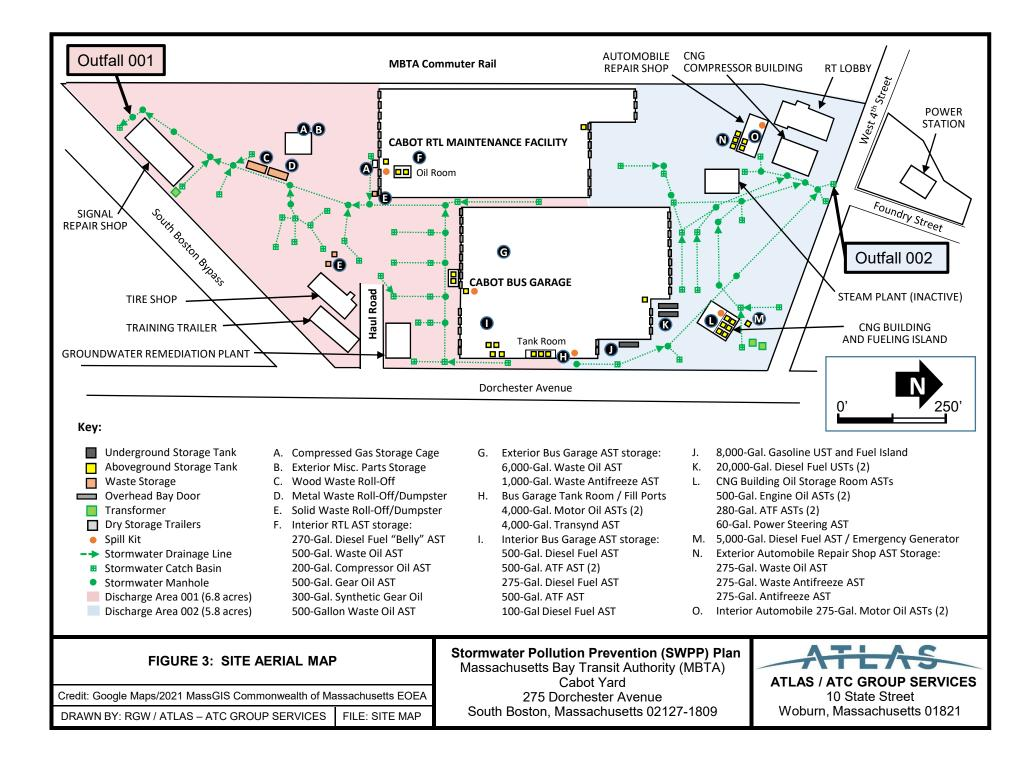
FIGURES:

Site Aerial Map
 Site Location Map
 Site Plan









ATTACHMENT A: Spill Reporting

A.1: List of Significant Spills or Leaks A.2: Information Provided to the National Response Center in the Event of a Discharge



ATTACHMENT A: SPILL REPORTING FORM A.1 — LIST OF SIGNIFICANT SPILLS OR LEAKS

Facility personnel will update this table whenever a significant Facility spill or leak occurs. Significant spills are releases within a 24-hour period of hazardous substances in excess of reportable quantities which are set amounts of substances in pounds, gallons, or other units and are listed in 40 CFR 117 and 40 CFR 302. This table and any associated spill forms/information will be kept with the SWPP Plan.

| | | | Release Description | | Description | |
|------|-----------------|-------------------|---------------------|-----------------------|--------------------|---|
| Date | Location/Source | Spill or Leak? | Type of Material | Quantity (gallons) | Reason for Release | Response Procedure and Preventative Measures |
| None | | | | | | |
| | | | | | | |
| | | | | | | |
| | | | | | | |
| | | | | | | |
| | | | | | | |
| | | | | | | |
| | | | | | | |



ATTACHMENT A: SPILL REPORTING FORM A.2 – INFORMATION PROVIDED TO THE NATIONAL RESPONSE CENTER IN THE EVENT OF A DISCHARGE

In the event of a spill discharge to navigable waters or adjoining shorelines, the following information will be provided to the NRC (also see Section 3.6 of the SWPP Plan)

| Facility Name: | | | | |
|------------------------------|-------------------------------|---|--------------------|--|
| Facility Address: | | | | |
| Discharge/Discovery Date: | | Time: | | |
| Name of reporting individual | | Telephone No. | | |
| Type of material discharged | | Estimated total quantity discharged: | | |
| Source of the discharge (spe | ecify): | Media affected (specify bel | ow checked media) | |
| | | 🗌 Soil 🛛 🗌 Wate | er 🗌 Other | |
| | | | | |
| | | | | |
| Actions taken: | | I | | |
| | | | | |
| | | | | |
| Damage or injuries 🗌 No 🗌 |] Yes (specify): | Evacuation needed? | o ☐ Yes (specify): | |
| | | | | |
| | | | | |
| Organizations | ☐ National Response Center (8 | 800-424-8802) | | |
| and individuals contacted | Time: | | | |
| | ☐ MassDEP (888-304-1133) | | | |
| | Time: | | | |
| | Local / Other (specify) | | | |
| | Time: | | | |
| | Cleanup Contractor (specify) | | | |
| | Time: | | | |
| | Facility personnel (Specify) | | | |
| | Time: | | | |



ATTACHMENT B: Stormwater Checklists and Other Documentation

- B1: SWPP Plan Revision Log
- B.2: Employee Training Log
- B.3: Quarterly Stormwater Discharge Visual Assessment Form
- B.4: Non-Stormwater Discharge Monitoring / Assessment Form



ATTACHMENT B: STORMWATER CHECKLISTS AND OTHER DOCUMENTATION FORM B.1: SWPP PLAN REVISION LOG

| Revision Date | Revision Made | Name / Signature of Person Responsible for Making Revision |
|---------------|------------------|---|
| | | |
| | | |
| | | |
| | | |
| | | |
| | | |
| | | |
| | | |
| | | |
| | | |
| | | |
| | | |
| | | |
| | | |
| | | |
| | | |
| | | |
| | | |
| | | |
| | | |
| | | |



ATTACHMENT B: STORMWATER CHECKLISTS AND OTHER DOCUMENTATION FORM B.2: EMPLOYEE TRAINING LOG

| Date | Employee Name | Description / Scope of Training |
|------|---------------|---------------------------------|
| | | |
| | | |
| | | |
| | | |
| | | |
| | | |
| | | |
| | | |
| | | |
| | | |
| | | |
| | | |
| | | |
| | | |
| | | |
| | | |
| | | |
| | | |
| | | |
| | | |
| | | |
| | | |



MBTA CABOT YARD ATTACHMENT B: STORMWATER CHECKLISTS AND OTHER DOCUMENTATION B.3: QUARTERLY STORMWATER QUALITY VISUAL ASSESSMENT

INSTRUCTIONS. Complete this form quarterly, during a qualifying rain event. One form must be completed for each stormwater discharge outfall. Corrective action is required if an inspection identifies an unauthorized discharge or BMPs that are not implemented or properly maintained Identify and complete any required corrective action as soon as possible. Any corrective action that requires the implementation of a new BMP requires an update to the Plan. Revisions to the Plan must be documented on Form C.4. Retain the completed form with the SWPP Plan.

| Outfall numbe | er: | Date & | Date & time collected: | | | | |
|---------------------|--|--------|------------------------|--------------------|----------------|----------|--|
| Nature of disc | charge (runoff or snowmelt): | Persor | collec | ting/examining san | nple: | | |
| QUALITY | DESCRIPTION | YES | NO | CHAF | RACTERIST | ICS | |
| Color | Does the stormwater appear to be colored? | | | Describe: | | | |
| Odor | Does the sample have an odor? | | | Describe Smell: | Solvent Other: | Musty | |
| Clarity | Is the stormwater clear or transparent? | | | Describe Clarity: | 🗌 Milky | 🗌 Opaque | |
| Floating Solids | Is there something floating on the surface of the sample? | | | Describe: | | | |
| Settled Solids | Is there something settled on the bottom of the sample? | | | Describe: | | | |
| Suspended Solids | Is there something suspended in stormwater sample? | | | Describe: | | | |
| Foam | Is there foam or material forming on the sample surface? | | | Describe: | | | |
| Oil Sheen | Can you see a rainbow effect or sheen on the water surface? | | | Describe: | | | |
| Other | Are there any other indicators of stormwater pollution? | | | Describe: | | | |
| minutes of a | e collected within the first 30 discharge event that occurred at s from the previous discharge | | | If no, explain why | y not: | | |
| [| Description Corrective Action/SWPF | Plan M | lodifica | ation | Da | ates | |
| | | | | | Initiated: | | |
| | | | | | Completed: | | |
| Name & Officia | I Title (type or print) | | | | Signed: | | |
| Signature | | | | | 1 | | |



ATTACHMENT B: STORMWATER CHECKLISTS AND OTHER DOCUMENTATION B.4: NON-STORMWATER DISCHARGE MONITORING/ASSESSMENT

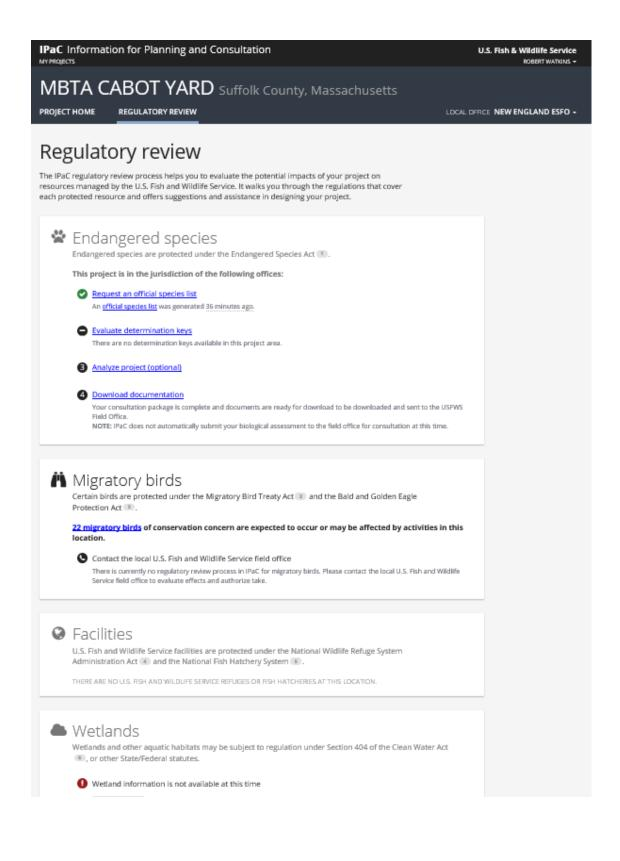
Note: Corrective action documentation is required if an assessment identifies any unauthorized non-stormwater discharges. Initiate documentation within 24 hours of the inspection. Corrective Action must be completed within 14 days of the inspection. Retain completed C-4 Forms with the SWPPP. Any Corrective Action requiring a new BMP requires an update to Section 4-1. Revisions to the SWPPP must be documented on C.1.

| Non-Stormwater Discharge Monitoring/Assessment | | Completed by: | | | | | | |
|--|--|--|---|---|--|--|--|---------------------------------|
| | | Title: | | | | | | |
| monito | ······································ | | Date: | | | | | |
| Outfall Directly ObservedMethod Used to Test or Evaluate Discharge | | Describe Results from Test for the Presence of Non-Stormwater Discharge | | | Identify P | Identify Potential Significant Sources | | |
| | Visual observ (5) consecutiv | ation after five /e dry days | | | | | | |
| | | | CORRECTIVE ACTI | ON DOC | UMENTATION | | | |
| Description of | of Issue | Descripti | on of Corrective Acti | n of Corrective Action SWPPP Modifications Date Initiated | | | Date Completed | |
| | | | | | | | | |
| | | | CERTI | FICATIO | N | | | |
| designed to assure t who managed the sy | hat qualified pe /stem, or those urate, and comp | rsonnel properly persons directly blete. I am aware | all attachments were gather and evaluate th responsible for gatheri that there are significa | e informang the inf | ition contained ther ormation, the inforn | ein. Based on mation contained | ny inquiry of the pe I is, to the best of r | rson or persons ny knowledge |
| A. Name & Official T | itle (type or prir | nt) | | B. Area | Code and Telepho | ne Number | | |
| C. Signature | | | | D. Date | Signed | | | |



ATTACHMENT C Endangered Species Information (Criterion A)









United States Department of the Interior

FISH AND WILDLIFE SERVICE New England Ecological Services Field Office 70 Commercial Street, Suite 300 Concord, NH 03301-5094 Phone: (603) 223-2541 Fax: (603) 223-0104 http://www.fws.gov/newengland



May 27, 2021

In Reply Refer To: Consultation Code: 05E1NE00-2021-SLI-3606 Event Code: 05E1NE00-2021-E-10816 Project Name: MBTA CABOT YARD

Subject: List of threatened and endangered species that may occur in your proposed project location or may be affected by your proposed project

To Whom It May Concern:

The enclosed species list identifies threatened, endangered, proposed and candidate species, as well as proposed and final designated critical habitat, that may occur within the boundary of your proposed project and/or may be affected by your proposed project. The species list fulfills the requirements of the U.S. Fish and Wildlife Service (Service) under section 7(c) of the Endangered Species Act (Act) of 1973, as amended (16 U.S.C. 1531 *et seq.*).

New information based on updated surveys, changes in the abundance and distribution of species, changed habitat conditions, or other factors could change this list. Please feel free to contact us if you need more current information or assistance regarding the potential impacts to federally proposed, listed, and candidate species and federally designated and proposed critical habitat. Please note that under 50 CFR 402.12(e) of the regulations implementing section 7 of the Act, the accuracy of this species list should be verified after 90 days. This verification can be completed formally or informally as desired. The Service recommends that verification be completed by visiting the ECOS-IPaC website at regular intervals during project planning and implementation for updates to species lists and information. An updated list may be requested through the ECOS-IPaC system by completing the same process used to receive the enclosed list.

The purpose of the Act is to provide a means whereby threatened and endangered species and the ecosystems upon which they depend may be conserved. Under sections 7(a)(1) and 7(a)(2) of the Act and its implementing regulations (50 CFR 402 *et seq.*), Federal agencies are required to utilize their authorities to carry out programs for the conservation of threatened and endangered species and to determine whether projects may affect threatened and endangered species and/or designated critical habitat.

A Biological Assessment is required for construction projects (or other undertakings having similar physical impacts) that are major Federal actions significantly affecting the quality of the human environment as defined in the National Environmental Policy Act (42 U.S.C. 4332(2) (c)). For projects other than major construction activities, the Service suggests that a biological evaluation similar to a Biological Assessment be prepared to determine whether the project may affect listed or proposed species and/or designated or proposed critical habitat. Recommended contents of a Biological Assessment are described at 50 CFR 402.12.

If a Federal agency determines, based on the Biological Assessment or biological evaluation, that listed species and/or designated critical habitat may be affected by the proposed project, the agency is required to consult with the Service pursuant to 50 CFR 402. In addition, the Service recommends that candidate species, proposed species and proposed critical habitat be addressed within the consultation. More information on the regulations and procedures for section 7 consultation, including the role of permit or license applicants, can be found in the "Endangered Species Consultation Handbook" at:

http://www.fws.gov/endangered/esa-library/pdf/TOC-GLOS.PDF

Please be aware that bald and golden eagles are protected under the Bald and Golden Eagle Protection Act (16 U.S.C. 668 *et seq*.), and projects affecting these species may require development of an eagle conservation plan

(http://www.fws.gov/windenergy/eagle_guidance.html). Additionally, wind energy projects should follow the wind energy guidelines (http://www.fws.gov/windenergy/) for minimizing impacts to migratory birds and bats.

Guidance for minimizing impacts to migratory birds for projects including communications towers (e.g., cellular, digital television, radio, and emergency broadcast) can be found at: http://www.fws.gov/migratorybirds/CurrentBirdIssues/Hazards/towers/towers.htm; http://www.towerkill.com; and ht www.fws.gov/migratorybirds/CurrentBirdIssues/Hazards/towers/comtow.html.

http://

We appreciate your concern for threatened and endangered species. The Service encourages Federal agencies to include conservation of threatened and endangered species into their project planning to further the purposes of the Act. Please include the Consultation Tracking Number in the header of this letter with any request for consultation or correspondence about your project that you submit to our office.

Attachment(s):

Official Species List

Official Species List

This list is provided pursuant to Section 7 of the Endangered Species Act, and fulfills the requirement for Federal agencies to "request of the Secretary of the Interior information whether any species which is listed or proposed to be listed may be present in the area of a proposed action".

This species list is provided by:

New England Ecological Services Field Office

70 Commercial Street, Suite 300 Concord, NH 03301-5094 (603) 223-2541

Project Summary

Consultation Code:05E1NE00-2021-SLI-3606Event Code:05E1NE00-2021-E-10816Project Name:MBTA CABOT YARDProject Type:** OTHER **Project Description:Stormwater Pollution Prevention PlanProject Location:**

Approximate location of the project can be viewed in Google Maps: <u>https://www.google.com/maps/@42.33942454800004,-71.05876210320561,14z</u>



Counties: Suffolk County, Massachusetts

Endangered Species Act Species

There is a total of 0 threatened, endangered, or candidate species on this species list.

Species on this list should be considered in an effects analysis for your project and could include species that exist in another geographic area. For example, certain fish may appear on the species list because a project could affect downstream species.

IPaC does not display listed species or critical habitats under the sole jurisdiction of NOAA Fisheries¹, as USFWS does not have the authority to speak on behalf of NOAA and the Department of Commerce.

See the "Critical habitats" section below for those critical habitats that lie wholly or partially within your project area under this office's jurisdiction. Please contact the designated FWS office if you have questions.

1. <u>NOAA Fisheries</u>, also known as the National Marine Fisheries Service (NMFS), is an office of the National Oceanic and Atmospheric Administration within the Department of Commerce.

Critical habitats

THERE ARE NO CRITICAL HABITATS WITHIN YOUR PROJECT AREA UNDER THIS OFFICE'S JURISDICTION.



Area of Interest (AOI) Information

Area : 2,009.02 acres

May 27 2021 14:39:28 Eastern Daylight Time



Atlantic Sturgeon Sea Turtles

1:9,028 0 0.05 0.1 0.2 m 0 0.07 0.15 0.3 km CRE. Gamin. IPC, Mixor This Facility conducts Sector P activities and is subject to the USEPA Stormwater 2021 MSGP.

Summary

| Name | Count | Area(acres) | Length(mi) |
|-----------------------------|-------|-------------|------------|
| Atlantic Sturgeon | 2 | 90.85 | N/A |
| Shortnose Sturgeon | 1 | 45.42 | N/A |
| Atlantic Salmon | 0 | 0 | N/A |
| Sea Turtles | 4 | 181.70 | N/A |
| Atlantic Large Whales | 0 | 0 | N/A |
| In or Near Critical Habitat | 0 | 0 | N/A |

Atlantic Sturgeon

| # | Feature ID | Species | Life Stage | Behavior | Zone | From | Until | From (2) | Until (2) | Area(acres) |
|---|---------------------|----------------------|------------|-------------------------|------|-------|-------|----------|-----------|-----------------|
| 1 | ANS_C50_ ADU_MAF | Atlantic sturgeon | Adult | Migrating & Foraging | N/A | 01/01 | 12/31 | N/A | N/A | 45.43 |
| 2 | ANS_C50_ SUB_MAF | Atlantic sturgeon | Subadult | Migrating & Foraging | N/A | 01/01 | 12/31 | N/A | N/A | 45.43 |

Shortnose Sturgeon

| # | Feature ID | Species | Life Stage | Behavior | Zone | From | Until | From (2) | Until (2) | Area(acres) |
|---|---------------------|-----------------------|------------|----------------------|------|-------|-------|----------|-----------|-----------------|
| 1 | SNS_C50_ ADU_MAF | Shortnose sturgeon | Adult | Migrating & Foraging | N/A | 04/01 | 11/30 | N/A | N/A | 45.42 |

Sea Turtles

| # | Feature ID | Species | Life Stage | Behavior | Zone | From | Until | From (2) | Until (2) | Area(acres) |
|---|---------------------|-------------------------------------|----------------------|-------------------------|--|------|-------|----------|-----------|-----------------|
| 1 | GRN_STN _AJV_MAF | Green sea turtle | Adults and juveniles | Migrating & Foraging | Maine to Massachus etts (N of Cape Cod) | 6/1 | 11/30 | No Data | No Data | 45.43 |
| 2 | KMP_STN _AJV_MAF | Kemp's ridley sea turtle | Adults and juveniles | Migrating & Foraging | Maine to Massachus etts (N of Cape Cod) | 6/1 | 11/30 | No Data | No Data | 45.43 |
| 3 | LTR_STN_ AJV_MAF | Leatherbac k sea turt l e | Adults and juveniles | Migrating & Foraging | Maine to Massachus etts (N of Cape Cod) | 6/1 | 11/30 | No Data | No Data | 45.43 |
| 4 | LOG_STN _AJV_MAF | Loggerhea d sea turtle | Adults and juveniles | Migrating & Foraging | Maine to Massachus etts (N of Cape Cod) | 6/1 | 11/30 | No Data | No Data | 45.43 |

DISCLAIMER: Use of this App does NOT replace the Endangered Species Act (ESA) Section 7 consultation process; it is a first step in determining if a proposed Federal action overlaps with listed species or critical habitat presence. Because the data provided through this App are updated regularly, reporting results must include the date they were generated. The report outputs (map/tables) depend on the options picked by the user, including the shape and size of the action area drawn, the layers marked as visible or selectable, and the buffer distance specified when using the "Draw your Action Area" function. Area calculations represent the size of overlap between the user-drawn Area of Interest (with buffer) and the specified S7 Consultation Area. Summary table areas represent the sum of these overlapping areas for each species group.

ATTACHMENT D: Stormwater Notice of Intent and MSGP Permit

D.1: Notice of Intent D.2: MSGP Permit



| FORM 3510 <i>-</i> 6 | \$epa | WASHINGTON, DC 20460 NOTICE OF INTENT (NOI) FOR STORMWATER DISCHARGES ASSO CIATED WITH INDUSTRIAL ACTIVITY UNDER THE NPDES MULTI-SECTOR GENER AL PERMIT | FORM Approved OMB I 2040-0004 |
|--|---|--|---|
| Permit Informat | ion | | |
| Master Permit | Number: MAR050000 | | |
| NPDES ID: MA | R053335 | | |
| Eligibilit | y Information | | |
| State/territory | where your facility is disc | charging: MA | |
| Does your fac | ility discharge to federally | y recognized Indian Country lands? No | |
| - | deral Operator" as defined /2021_msgpappendix_ | d in Appendix A (https://www.epa.gov/sites/production/files/2021- adefinitions.pdf)? | |
| No | | | |
| Which type of | form would you like to su | ubmit? Notice of Intent (NOI) | |
| and the allowa cann ot becom | ble non-stormwater disch e authorized or shielded f | at I understand that the MSGP only authorizes the stormwater discharge harges listed in Part 1.2.2. Any discharges not expressly authorized in th from liability under CWA section 402(k) by disclosure to EPA, state, or lo | his pe <i>r</i> mit ocal authorities |
| and the allowa cannot becom after issuance Pollution Prev the allowables | ble non-stormwater disch e authorized or shielded f of this permit via any me ention Plan (SWPPP), dur | harges listed in Part 1.2.2. Any discharges not expressly authorized in th | his pe <i>r</i> mit ocal authorities e Stormwater age other than |
| and the allowa cannot becom after issuance Pollution Prev the allowable s covered under Yes Are you a new | ble non-stormwater disch e authorized or shielded f of this permit via any me ention Plan (SWPPP), dur stormwater and non-storr r another NPDES permit. | harges listed in Part 1.2.2. Any discharges not expressly authorized in the from liability under CWA section 402(k) by disclosure to EPA, state, or lo ans, including the Notice of Intent (NOI) to be covered by the permit, the ring an inspection, etc. If any discharges requiring NPDES permit covera mwater discharges listed in Parts 1.2.1. and 1.2.2. will be discharged, the rce as defined in Appendix A (https://www.epa.gov/sites/production/files | his permit ocal au thorities e Stormwater age ot her than ey must be |
| and the allowa cannot becom after issuance Pollution Prev the allowable s covered under Yes Are you a new | ble non-stormwater disch e authorized or shielded f of this permit via any me ention Plan (SWPPP), dur stormwater and non-storm r another NPDES permit. | harges listed in Part 1.2.2. Any discharges not expressly authorized in the from liability under CWA section 402(k) by disclosure to EPA, state, or lo ans, including the Notice of Intent (NOI) to be covered by the permit, the ring an inspection, etc. If any discharges requiring NPDES permit covera mwater discharges listed in Parts 1.2.1. and 1.2.2. will be discharged, the rce as defined in Appendix A (https://www.epa.gov/sites/production/files | his permit ocal au thorities e Stormwater age ot her than ey must be |
| and the allowa cann ot becom after issuance Pollution Prev the allowables covered under Yes Are you a new 01/d ocuments <u>No</u> | ble non-stormwater disch e authorized or shielded f of this permit via any me ention Plan (SWPPP), dur storm water and non-storr r another NPDES permit. discharger or a new sour /2021_msgpappendix_ | harges listed in Part 1.2.2. Any discharges not expressly authorized in the from liability under CWA section 402(k) by disclosure to EPA, state, or lo ans, including the Notice of Intent (NOI) to be covered by the permit, the ring an inspection, etc. If any discharges requiring NPDES permit covera mwater discharges listed in Parts 1.2.1. and 1.2.2. will be discharged, the rce as defined in Appendix A (https://www.epa.gov/sites/production/files | his permit ocal au thorities e Stormwater age ot her than ey must be |
| and the allowa cann ot becom after issuance Pollution Prev the allowable is covered under Yes Are you a new 01/d ocuments № Have sto | ble non -stormwater disch e authorized or shielded f of this permit via any me ention Plan (SWPPP), dur stormwater and non-storm r another NPDES permit. discharger or a new soun /2021_msgpappendix_ ormwater discharges from res, provide your most cu | harges listed in Part 1.2.2. Any discharges not expressly authorized in the from liability under CWA section 402(k) by disclosure to EPA, state, or lo ans, including the Notice of Intent (NOI) to be covered by the permit, the ring an inspection, etc. If any discharges requiring NPDES permit covera mwater discharges listed in Parts 1.2.1. and 1.2.2. will be discharged, the rice as defined in Appendix A (https://www.epa.gov/sites/production/files adefinitions.pdf)? | his permit ocal au thorities e Stormwater age other than ey must be s/2021 - |
| and the allowa cann ot becom after issuance Pollution Prev the allowables covered under <u>Yes</u> Are you a new 01/d ocuments <u>No</u> • Have sto • If y | ble non -stormwater disch e authorized or shielded f of this permit via any me ention Plan (SWPPP), dur stormwater and non-storm r another NPDES permit. discharger or a new soun /2021_msgpappendix_ ormwater discharges from res, provide your most cu | harges listed in Part 1.2.2. Any discharges not expressly authorized in the from liability under CWA section 402(k) by disclosure to EPA, state, or lo ans, including the Notice of Intent (NOI) to be covered by the permit, the ring an inspection, etc. If any discharges requiring NPDES permit covera mwater discharges listed in Parts 1.2.1. and 1.2.2. will be discharged, the rce as defined in Appendix A (https://www.epa.gov/sites/production/files adefinitions.pdf)? | his permit ocal au thorities e Stormwater age other than ey must be s/2021 - |
| and the allowa cann ot becom after issuance Pollution Prev the allowable is covered under <u>Yes</u> Are you a new 01/d ocuments <u>No</u> • Have sto <u>Mo</u> • If y the <u>Mo</u> • Are you policy as | ble non-stormwater disch e authorized or shielded f of this permit via any me ention Plan (SWPPP), dur stormwater and non-storm r another NPDES permit. discharger or a new sour /2021_msgpappendix_ ormwater discharges from res, provide your most cu e NPDES permit number if AR053335 discharging to any waters | harges listed in Part 1.2.2. Any discharges not expressly authorized in the from liability under CWA section 402(k) by disclosure to EPA, state, or lo hans, including the Notice of Intent (NOI) to be covered by the permit, the ring an inspection, etc. If any discharges requiring NPDES permit covera mwater discharges listed in Parts 1.2.1. and 1.2.2. will be discharged, the rce as defined in Appendix A (https://www.epa.gov/sites/production/files adefinitions.pdf)? In your facility been covered previously under an NPDES permit? Yes rrent NPDES ID (i.e., permit tracking number) if you had coverage under f you had coverage under an EPA individual permit: s of the U.S. that are designated by the state or tribal authority under its ing National Resource water)? (See Appendix L | his permit ocal au thorities e Stormwater age other than ey must be s/2021 - r EPA's MSGP or |
| and the allowa cann ot becom after issuance Pollution Prev the allowable is covered under Yes Are you a new 01/d ocuments No Have stor the M. Are you policy as (https://w | ble non -stormwater disch e authorized or shielded f of this permit via any me ention Plan (SWPPP), dur stormwater and non-storm r another NPDES permit. discharger or a new sour /2021_msgpappendix_ ormwater discharges from res, provide your most cu e NPDES permit number if AR053335 discharging to any waters s a Tier 3 water (Outstand vww.epa.gov/sites/produc | harges listed in Part 1.2.2. Any discharges not expressly authorized in the from liability under CWA section 402(k) by disclosure to EPA, state, or lo hans, including the Notice of Intent (NOI) to be covered by the permit, the ring an inspection, etc. If any discharges requiring NPDES permit covera mwater discharges listed in Parts 1.2.1. and 1.2.2. will be discharged, the rce as defined in Appendix A (https://www.epa.gov/sites/production/files adefinitions.pdf)? In your facility been covered previously under an NPDES permit? Yes rrent NPDES ID (i.e., permit tracking number) if you had coverage under f you had coverage under an EPA individual permit: s of the U.S. that are designated by the state or tribal authority under its ing National Resource water)? (See Appendix L | his permit ocal au thorities e Stormwater age other than ey must be s/2021 - r EPA's MSGP or |
| and the allowa cann ot becom after issuance Pollution Prev the allowables covered under <u>Yes</u> Are you a new 01/d ocuments <u>No</u> Have stor <u>Mo</u> Are you policy as (https://w 01/d ocum <u>No</u> What is the leg | ble non -stormwater disch e authorized or shielded f of this permit via any me ention Plan (SWPPP), dur storm water and non-storm r another NPDES permit. /2021_msgpappendix_ /2021_msgpappendix_ ormwater discharges from res, provide your most cu e NPDES permit number if AR053335 discharging to any waters is a Tier 3 water (Outstand vww.epa.gov/sites/produc ments/2021_msgpappendia gal name of the Operator a | harges listed in Part 1.2.2. Any discharges not expressly authorized in the from liability under CWA section 402(k) by disclosure to EPA, state, or lo- trans, including the Notice of Intent (NOI) to be covered by the permit, the ring an inspection, etc. If any discharges requiring NPDES permit covera mwater discharges listed in Parts 1.2.1. and 1.2.2. will be discharged, the rce as defined in Appendix A (https://www.epa.gov/sites/production/files a | his permit ocal au thorities e Stormwater age other than ey must be s/2021 - r EPA's MSGP or |
| and the allowa cann ot becom after issuance Pollution Prev the allowable is covered under Yes Are you a new 01/documents No Have stor M Are you policy as (https://w 01/docum No What is the leg 01/documents | ble non -stormwater disch e authorized or shielded f of this permit via any me ention Plan (SWPPP), dur storm water and non-storm r another NPDES permit. discharger or a new sour /2021_msgpappendix_ ormwater discharges from res, provide your most cu e NPDES permit number if AR053335 discharging to any waters s a Tier 3 water (Outstand vww.epa.gov/sites/produc ments/2021_msgpappe | harges listed in Part 1.2.2. Any discharges not expressly authorized in the from liability under CWA section 402(k) by disclosure to EPA, state, or lo ans, including the Notice of Intent (NOI) to be covered by the permit, the ring an inspection, etc. If any discharges requiring NPDES permit covera mwater discharges listed in Parts 1.2.1. and 1.2.2. will be discharged, the rce as defined in Appendix A (https://www.epa.gov/sites/production/files adefinitions.pdf)? hyour facility been covered previously under an NPDES permit? Yes urrent NPDES ID (i.e., permit tracking number) if you had coverage under f you had coverage under an EPA individual permit: s of the U.S. that are designated by the state or tribal authority under its ing National Resource water)? (See Appendix L ction/files/2021- endix_llist_of_tier_3_tier_2_and_tier_2.5_waters.pdf)) as defined in Appendix A (https://www.epa.gov/sites/production/files/202 adefinitions.pdf)? | his permit ocal au thorities e Stormwater age other than ey must be s/2021 - r EPA's MSGP or |
| and the allowa cann ot becom after issuance Pollution Prev the allowable is covered under Yes Are you a new 01/documents No Have sto M Are you policy as (https://v 01/documents Mo What is the leg 01/d ocuments Massachusetts | ble non -stormwater disch e authorized or shielded f of this permit via any me ention Plan (SWPPP), dur storm water and non-storm r another NPDES permit. discharger or a new sour /2021_msgpappendix_ ormwater discharges from res, provide your most cu e NPDES permit number if AR053335 discharging to any waters is a Tier 3 water (Outstand www.epa.gov/sites/produc ments/2021_msgpappendix_ gal name of the Operator a /2021_msgpappendix_ is Bay Transportation Author | harges listed in Part 1.2.2. Any discharges not expressly authorized in the from liability under CWA section 402(k) by disclosure to EPA, state, or lo ans, including the Notice of Intent (NOI) to be covered by the permit, the ring an inspection, etc. If any discharges requiring NPDES permit covera mwater discharges listed in Parts 1.2.1. and 1.2.2. will be discharged, the rce as defined in Appendix A (https://www.epa.gov/sites/production/files adefinitions.pdf)? hyour facility been covered previously under an NPDES permit? Yes urrent NPDES ID (i.e., permit tracking number) if you had coverage under f you had coverage under an EPA individual permit: s of the U.S. that are designated by the state or tribal authority under its ing National Resource water)? (See Appendix L ction/files/2021- endix_llist_of_tier_3_tier_2_and_tier_2.5_waters.pdf)) as defined in Appendix A (https://www.epa.gov/sites/production/files/202 adefinitions.pdf)? rity vity as defined in Appendix A (https://www.epa.gov/sites/production/files/202 | his permit ocal au thorities e Stormwater age other than ey must be s/2021 - r EPA's MSGP or antidegradation |

| Operator Information | |
|---|--------------|
| Operator Information | |
| Operator Name: Massachusetts Bay Transportation Authority | |
| operator Name. Massaonusetts bay mansportation Authonity | |
| Operator Mailing Address | |
| Address Line 1: 10 Park Plaza | |
| Address Line 2: Suite 6720 | City: Boston |
| ZIP/Postal Code: 02116 | State: MA |
| County or Similar Division: Suffolk | |
| | |
| Operator Point of Contact Informat | ion |
| First Name Middle Initial Last Name: Cosette DeCoste | |
| Title: Environmental Compliance Officer | |
| Phone: 617-780-4056 Ext.: | |
| Email: <u>cdecoste@MBTA.com</u> | |
| NOI Preparer Information | |
| ☑ This NOI is being prepared by someone other than the certifie | ır. |
| First Name Middle Initial Last Name: Robert G Watkins | |
| Organization: ATC Group Services LLC - An Atlas Company | |
| Phone: 978-761-8735 Ext.: | |
| Email: bob.watkins@atcgs.com | |
| | |
| Facility Information | |
| Equility Information | |
| Facility Information | |
| | |
| Facility Address | |
| Address Line 1: 275 DORCHESTER AVENUE | |
| Address Line 2: | City: BOSTON |
| ZIP/Postal Code: 02118 | State: MA |
| County or Similar Division: Suffolk | |

Latitude/Longitude for the Facility

Latitude/Longitude: 42.339083°N, 71.057288°W

Latitude/Longitude Data Source: Map

Horizontal Reference Datum: NAD 27

General Facility Information

What is the ownership type of the facility? State Government

Estimated area of industrial activity at your facility exposed to stormwater (rounded to the nearest quarter acre): 30

Is your facility presently inactive and unstaffed? No

Exception for Inactive and Unstaffed Facilities: The requirement for indicator monitoring, impaired waters monitoring, and/or benchmark monitoring does not apply at a facility that is inactive and unstaffed, as long as there are no industrial materials or activities exposed to stormwater.

If circumstances change during the permit term that affect your qualifications for this exception to monitoring requirements (i.e. industrial materials or activities exposure to stormwater or your facility's active/inactive and staffed/unstaffed status) you must submit a NOI notifying EPA of the change in circumstances.

Sector-Specific Information

Primary Sector: P

Primary Subsector: P1

Primary SIC Code: 4111

Discharge Information

By indicating "Yes" below, I confirm that I understand that the MSGP only authorizes the stormwater discharges in Part 1.2.1 and the allowable non-stormwater discharges listed in Part 1.2.2. Any discharges not expressly authorized in this permit cannot become authorized or shielded from liability under CWA section 402(k) by disclosure to EPA, state, or local authorities after issuance of this permit via any means, including the Notice of Intent (NOI) to be covered by the permit, the Stormwater Pollution Prevention Plan (SWPPP), during an inspection, etc. If any discharges requiring NPDES permit coverage other than the authorized stormwater and non-stormwater discharges listed in Parts 1.2.1 and 1.2.2 will be discharged, they must be covered under another NPDES permit.

Yes

Federal Effluent Limitation Guidelines

Identify the Effluent Limitation Guideline(s) that apply to your stormwater discharges.

There are no guidelines associated with the sector(s) selected in the Facility Information section above.

Are you requesting permit coverage for any stormwater discharges subject to effluent limitation guidelines? No

Other Discharge Information

Does your facility discharge into a Municipal Separate Sewer System (MS4)? \underline{Yes}

✤ If yes, provide the name of the MS4 operator: Boston Water and Sewer Commission

Receiving Waters Information

List all of the stormwater discharge points from your facility.

Discharge Point 002: Catch Basin South of the Signal Repair Shop

Applicable Sectors

Select the Sectors/Subsector(s) that apply to this discharge point.

| | | Sector | Subsector | SIC/Activity Code |
|---|---|--|--|----------------------|
| e | 3 | P - LAND TRANSPORTATION AND WAREHOUSING | P1 - Railroad Transportation; Local and Highway Passenger Transportation; Motor Freight Transportation and Warehousing; United States Postal Service; Petroleum Bulk Stations and Terminals | 4111 |

Latitude/Longitude: 42.3373°N, 71.0593°W

□ This discharge point is Substantially Identical to an existing discharge point.

Receiving Water

GNIS Name: n/a Waterbody Name: Fort Point Channel (MA70-02)

Listed Water ID: n/a

Is this receiving water saltwater or freshwater? Freshwater

Is this receiving water designated by the state or tribal authority under its antidegradation policy as a Tier 2 (or Tier 2.5) water (water quality exceeds levels necessary to support propagation of fish, shell fish, and wildlife and recreation in and on the water)?

No

Will you have storm water discharges from paved surfaces that will be initially sealed or re-sealed with coal-tar sealcoat where industrial activities are located during coverage under this permit?

No

Benchmark Monitoring

Are you subject to benchmark monitoring requirements for a hardness-dependent metal? No

Impaired Waters Monitoring

NOTE: The information automatically populated in this section for determining if the receiving water is listed as impaired on the 303(d) list and in need of a TMDL, the cause(s) of the impairment if the receiving water is impaired on the CWA 303(d) list, if a TMDL has been completed for the receiving waterbody, and the TMDL ID and pollutants for which there is a TMDL may be outdated and inaccurate. It is recommended that you consult with your state's guidance for discharges into impaired waters to determine the correct pollutants and TMDLS and update the causes for the impairment and TMDL information accordingly.

Massachusetts Impaired Waters (IW) information and required monitoring parameters available at:

https://www.mass.gov/lists/integrated-lists-of-waters-related-reports (https://www.mass.gov/lists/integrated-lists-of-waters-related-reports)

https://www3.epa.gov/region1/npdes/stormwater/assets/pdfs/msgp-2021-part-425-parameters-ma.pdf (https://www3.epa.gov/region1/npdes/stormwater/assets/pdfs/msgp-2021-part-425-parameters-ma.pdf)

Where the Massachusetts monitoring guidance identifies one or more monitoring parameters that are different than the identified pollutant causing the impairment, indicate the monitoring parameter(s) as the pollutant(s) causing the impairment in the table below (select Yes for "Is the receiving water listed as impaired on the 303(d) list and in need of a TMDL?" to display the pollutant table). Where the monitoring guidance indicates No Monitoring Required "NMR" for the pollutant causing the impairment from pollutant and delete any that were automatically populated in the table.

Is the receiving water listed as impaired on the 303(d) list and in need of a TMDL? $\,{\rm Yes}$

| Cause of Impairment Group | Pollutant |
|---------------------------|--------------------------|
| NUTRIENTS | Nitrogen, total |
| NUTRIENTS | Phosphorus, total [as P] |
| PATHOGENS | Enterococci |
| PATHOGENS | Coliform, fe cal general |

Has a TMDL been completed for this receiving waterbody? No

Discharge Point 001: Catch Basin located on West 4th Street Near MBTA Parking

Applicable Sectors

Select the Sectors/Subsector(s) that apply to this discharge point.

| | Sector | Subsector | SIC/Activity Code |
|---|--|--|----------------------|
| ⊻ | P - LAND TRANSPORTATION AND WAREHOUSING | P1 - Railroad Transportation; Local and Highway Passenger Transportation; Motor Freight Transportation and Warehousing; United States Postal Service; Petroleum Bulk Stations and Terminals | 4111 |

Latitude/Longitude: 42.342°N, 71.059°W

□ This discharge point is *Substantially Identical* to an existing discharge point.

Receiving Water

GNIS Name: n/a Waterbody Name: Fort Point Channel (MA70-02) Listed Water ID: n/a

Is this receiving water saltwater or freshwater? Freshwater

Is this receiving water designated by the state or tribal authority under its antidegradation policy as a Tier 2 (or Tier 2.5) water (water quality exceeds levels necessary to support propagation of fish, shell fish, and wildlife and recreation in and on the water)?

No

Will you have storm water discharges from paved surfaces that will be initially sealed or re-sealed with coal-tar sealcoat where industrial activities are located during coverage under this permit?

No

Benchmark Monitoring

Are you subject to benchmark monitoring requirements for a hardness-dependent metal? No

Impaired Waters Monitoring

NOTE: The information automatically populated in this section for determining if the receiving water is listed as impaired on the 303(d) list and in need of a TMDL, the cause(s) of the impairment if the receiving water is impaired on the CWA 303(d) list, if a TMDL has been completed for the receiving waterbody, and the TMDL ID and pollutants for which there is a TMDL may be outdated and inaccurate. It is recommended that you consult with your state's guidance for discharges into impaired waters to determine the correct pollutants and TMDLS and update the causes for the impairment and TMDL information accordingly.

Massachusetts Impaired Waters (IW) information and required monitoring parameters available at:

https://www.mass.gov/lists/integrated-lists-of-waters-related-reports (https://www.mass.gov/lists/integrated-lists-of-waters-related-reports)

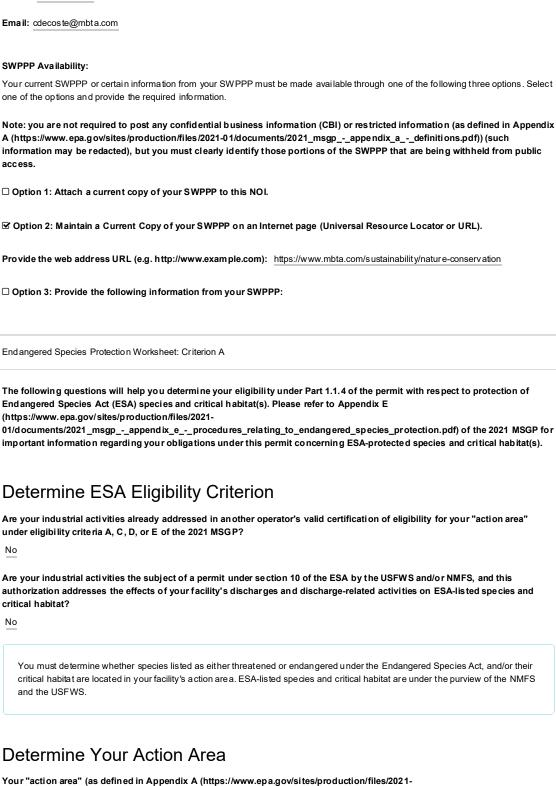
https://www3.epa.gov/region1/npdes/stormwater/assets/pdfs/msgp-2021-part-425-parameters-ma.pdf (https://www3.epa.gov/region1/npdes/stormwater/assets/pdfs/msgp-2021-part-425-parameters-ma.pdf)

Where the Massachusetts monitoring guidance identifies one or more monitoring parameters that are different than the identified pollutant causing the impairment, indicate the monitoring parameter(s) as the pollutant(s) causing the impairment in the table below (select Yes for "Is the receiving water listed as impaired on the 303(d) list and in need of a TMDL?" to display the pollutant table). Where the monitoring guidance indicates No Monitoring Required "NMR" for the pollutant causing the impairment for oup/Pollutant and delete any that were automatically populated in the table.

Is the receiving water listed as impaired on the 303(d) list and in need of a TMDL? Yes

| Cause of Impairment Group | Pollutant | | | | |
|---|--------------------------|--|--|--|--|
| NUTRIENTS | Nitrogen, total | | | | |
| NUTRIENTS | Phosphorus, total [as P] | | | | |
| PATHOGENS | Enterococci | | | | |
| PATHOGENS | Coliform, fecal general | | | | |
| Has a TMDL been completed for this receiving waterbody? No | | | | | |
| | | | | | |
| | | | | | |
| | | | | | |
| | | | | | |
| | | | | | |
| SWPPP Information | | | | | |
| Has the SWPPP been prepared in advance of filing this NOI, as required? Yes | | | | | |
| SWPPP Contact Information : | | | | | |
| First Name Middle Initial Last Name: Cosette DeCoste | | | | | |
| | | | | | |

Phone: 617-780-4056



Ext.:

01/documents/2021_msgp_-appendix_a_-definitions.pdf)) includes all areas to be affected directly or indirectly by the action and not merely the immediate area involved in the action, including areas beyond the footprint of the facility that are likely to be affected by storm water discharges, discharge-related activities, and authorized non-stormwater discharges. You must select and confirm that all the following are true:

4

In determining my "action area", I have considered that discharges of pollutants into downstream areas can expand the action area well beyond the footprint of my facility and the discharge point(s). I have taken into account the controls I will be implementing to minimize pollutants and the receiving waterbody characteristics (e.g. perennial, intermittent, ephemeral) in determining the extent of physical, chemical, and/or biotic effects of the discharges. I confirm that all receiving waterbodies that could receive pollutants from my facility are included in my action area.

True

In determining my "action area", I have considered that discharge-related activities must also be accounted for in determining my action area. I understand that discharge-related activities are any activities that cause, contribute to, or result in stormwater and authorized non-stormwater point source discharges, and measures such as the siting, construction, and operation of stormwater controls to control, reduce, or prevent pollutants from being discharged. I understand that any new or modified stormwater controls that will have noise or other similar effects, and any disturbances associated with construction of controls, are part of my action area.

True

Provide a written description of your action area and explain your rationale for the extent of the action area drawn on your map. Click here for an example.

The action area is the footprint of the Facility and a one mile radius, si nce stormwater is directed to a subsurface MS4, which is commingled with a ll area stormwater and discharges to the Inner Boston Harbor - Fort Point Channel, approximately 0.5 miles northwest of the Facility.

Attach a map of the action area for your facility. Mapping tool IPaC (the Information, Planning, and Consultation System) located at http://ecos.fws.gov/ipac/ (https://ecos.fws.gov/ipac/) or click here (/net-msgp/documents/action_area_exam ple.pdf) for an example.

| Name | Uploaded Date | Size |
|---|---------------|-----------|
| LCABOT YARD NMFS S7 052721.pdf (attachment/717207) | 05/27/2021 | 586.71 KB |
| CABOT YARD NLEB IPAC 052721.pdf (attachment/717206) | 05/27/2021 | 182.72 KB |

Determine if ESA-listed species and/or critical habitat are in your facility's action area.

ESA-listed species and critical habitat are under the purview of the NMFS and the USFWS, and in many cases, you will need to acquire species and critical habitat lists from both federal agencies.

National Marine Fisheries Service (NMFS)

To obtain NMFS-listed species and critical habitat information, use the resources listed below:

General Resources:

- NOAA Fisheries, Regions Page (https://www.fisheries.noaa.gov/regions)
- For the Northeastern U.S.:
 - NOAA Fisheries Greater Atlantic Region ESA Section 7 Mapper (https://noaa.maps.ar.cgis.com/apps/webappyiewer/index.html?id=1bc332edc5204e03b250ac11f9914a27)
 - (nups://noaa.maps.arcgis.com/apps/webappviewer/index.nim?id=1bc532edc5204e05b

For Puerto Rico:

 Acropora critical habitat map (https://www.fisheries.noaa.gov/resource/map/acropora-elkhorn-and-staghorn-coralcritical-habitat-map-and-gis-data)

 Green turtle critical habitat map (https://www.fisheries.noaa.gov/resource/map/green-turtle-critical-habitat-map-and-gisdata) Hawksbill Turtle critical habitat map (https://www.fisheries.noaa.gov/resource/map/hawksbill-turtle-critical-habitat-mapand-gis-data) Western U.S.: · West Coast Region Protected Resources App (https://www.webapps.nwfsc.noaa.gov/portal/apps/webappviewer/index.html? id=7514c715b8594944a6e468dd25aaacc9) Pacific Islands: · Contact the Pacific Islands Regional Office at (808) 725-5000 or pirohonolulu@noaa.gov (mailto:pirohonolulu@noaa.gov) I have checked the web pages listed above and confirmed that: There are no NMFS-listed species and/or critical habitat in my action area. U.S. Fish and Wildlife Service (USFWS) To obtain FWS-listed species and critical habitat information, use the resources listed below: IPaC (the Information, Planning, and Consultation System) (https://ecos.fws.gov/ipac/) · For instructions for using IPaC, click here. I have checked the webpages listed above and confirmed that: There are no FWS-listed species and/or critical habitat in my action area.

You are eligible under Criterion A

Identify the USFWS and NMFS information sources used (Note: state resources are not acceptable):

I have used both the iPAC and NMFS Section 7 Mapper On-Line Programs to make this determination.

You must attach copies of any letters or other communications with the USFWS or NMFS. Attaching aerial image(s) of the site to this NOI is helpful to EPA, USFWS, and NMFS in confirming eligibility under this criterion.

| Name | Uploaded Date | Size |
|--|---------------|-----------|
| LCABOT YARD NLEB IPAC 052721.pdf (attachment/717211) | 05/27/2021 | 182.72 KB |

Historic Preservation: Criterion A

The following questions will help you determine your eligibility under Part 1.1.5 of the permit with respect to preservation of historic properties. You may still use the paper instructions in Appendix F (https://www.epa.gov/sites/production/files/2021-01/documents/2021_msgp_-_appendix_f_-procedures_relating_to_historic_properties_preservation.pdf) of the MSGP in advance or in conjunction with answering the questions in this section of the form. For more information about your State Historic Preservation Office (SHPO) or Tribal Historic Preservation Office (THPO), please visit the National Park Service (NPS) websites at:

- State Historic Preservation Office (SHPO) (https://www.nps.gov/subjects/nationalregister/state-historic-preservationoffices.htm)
- Tribal Historic Preservation Office (THPO) (https://www.nps.gov/history/tribes/Tribal_Historic_Preservation_Officers_Program.htm)

Are you an existing facility that is resubmitting for certification under the 2021 MSGP? No

Are you constructing or installing any storm water control measures? No

You are eligible under Criterion A.

Certification Information

I certify under penalty of law that this document and all attachments were prepared under my direction or supervision in accordance with a system designed to assure that qualified personnel properly gathered and evaluated the information submitted. Based on my inquiry of the person or persons who manage the system, or those persons directly responsible for gathering the information, the information submitted is, to the best of my knowledge and belief, true, accurate, and complete. I have no personal knowledge that the information submitted is other than true, accurate, and complete. I am aware that there are significant penalties for submitting false information, including the possibility of fine and imprisonment for knowing violations. Signing an electronic document on behalf of another person is subject to criminal, civil, administrative, or other lawful action.

Certified By: Cosette M. DeCoste

Certifier Title: Environmental Compliance Officer

Certifier Email: cdecoste@mbta.com

Certified On: 05/28/2021 8:08 AM ET